LOS ANGELES COUNTY DEPARTMENT OF PUBLIC WORKS

BENCHMARKS



COVINA QUAD

2005 ADJUSTMENT 2005 BASELINE NAVD 88 DATUM FOOT/METER

PREFACE

The Department of Public Works level net is composed of more than 1,700 miles or 2720 kilometers of levels supporting in excess of 9,000 benchmarks. Previously when a major readjustment of the net was undertaken, to emphasize the complete break with previous elevations, the CY, CG, and CL, series benchmarks were re-labeled DY, DG, and DL, respectively. Beginning in 1993 the Baseline readjustment year will be indicated on Baseline BM's, as indicated below (*). Henceforth all BM numbers will be labeled as a Y, G, or L series that will no longer indicate the major adjustment year.

To facilitate the adjustment, indexing and distribution of the adjusted values of the net, the county territory was divided into 33 quads or areas. For the identification purposes each quad was given a name (i.e. "Rosemead"," La Mirada", and "Santa Fe"...etc). When benchmarks and elevations in the quad are used, the name of the bench and quad must be stated in the description, i.e.:

(*) BASELINE 90.057 L&BR IN CTR OF CB RET @ NE COR Y 9191 (1990) 295.461 LA HABRA BLVD & VALLEY HOME AVE

It is expected that this general adjustment will for the most part remain sound for 8 to 10 years. Updating constrained adjustments will continue in the future. When a quad is readjusted, new elevations will be published and the date of readjustment will be noted in the benchmark description. Two benchmarks with different adjustment dates will not normally agree with each other.

The basic accuracy of the net is reflected by an indicated field probable error of \pm 0.017 feet per mile (4mm per kilometer) of leveling as determined from conditions of closure. However, many years of experience in vertical control in the greater Los Angeles basin and Antelope Valley indicates that because of varying degrees of subsidence and heaving, the true datum is recovered only by obtaining substantial agreement of a number of benchmarks.

The users of this network of benchmarks are invited to assist in its maintenance by notifying this department of cases of obliteration, apparent mistakes in descriptions or elevations, and the disturbance of benchmarks.

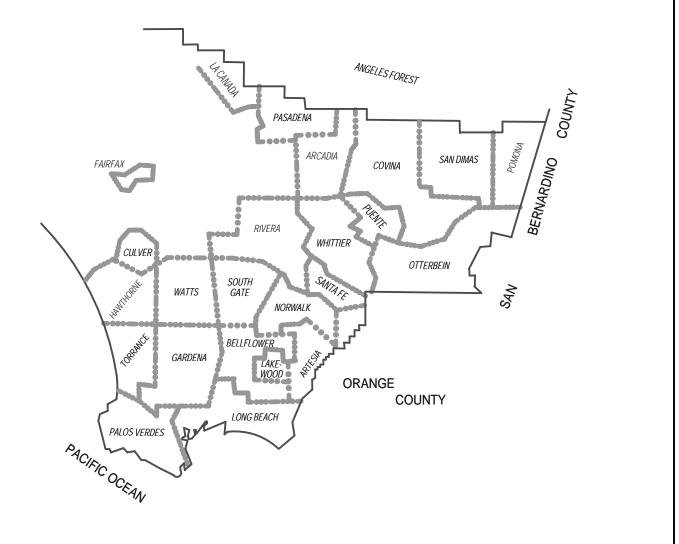
Datum: North American Vertical Datum of 1988 (NAVD88)

Note: NAVD 1988 minus approximately 2.3 feet (70 cm) equals NGVD 1929 Datum. For more accurate equations at individual benchmarks refer to previous publications.

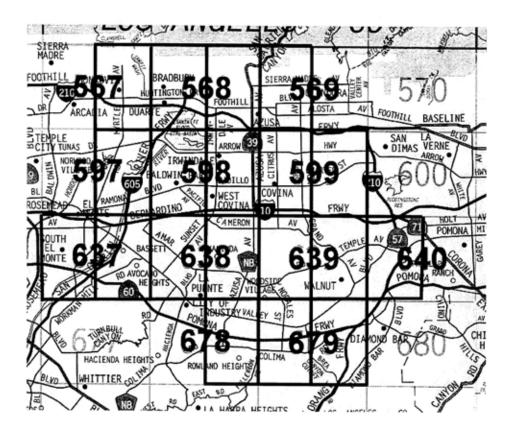
Abbreviations used in Benchmark Descriptions

Abbreviations	Descriptions	Abbreviations	Descriptions
ABUT	Abutment	LT	Lead and Tack
ALG	Along	LACE	Los Angeles City Engineer
ANG PT	Angle Point	LACS	La County Engineer
B/W	Back of Walk	LAFC	La County Flood Control
BCR	Begin Curb Return	L&BN	Lead and Bench Nail
BC	Begin Curve	L&BR	Lead and Brad
BLDG	Building	L&N	Lead and Nail
BM	Benchmark	L&SPK	Lead and Spike
BT SPK	Boat or Bolt Spike	L&T	Lead and Tack
BR CAP	Brass Cap Monument	MCR	Middle Curb Return
C B	Catch Basin	MKD	Marked
CTR	Center	MC	Middle Curve
C/L	Centerline	MON	Monument
C/L INT	Centerline Intersection	N/O	North of
C/L PROD	Centerline Produced	NR	Near
CONC	Concrete	OPP	Opposite
COR	Corner	PI	Point of Intersection
COE	Corps of Engineers	PK&W	PK Nail and Washer
CULV	Culvert	P/L	Property Line
CYN	Canyon	POST	Point on Simi-Tangent
СВ	Curb	PP	Power Pole
CS MON	Co. Eng. Monument	PVMT	Pavement
CT SPK	Cut Spike	PROD	Produced
DPW	Dept of Public Works	RD	Road
DR	Driveway	RDBM	Road Dept Benchmark
E/O	East of	RDBM TAG	Road Dept Benchmark Tag
ECR	End Curb Return	RR	Railroad
EC	End Curve	R/W	Right of Way
ENT	Entrance	SDMH	Storm Drain Manhole
FL	Flow line	SMH	Sewer Manhole
FTG	Footing	SPK	Spike
FRWY	Freeway	ST&W	Spike Tin and Washer
F/W	Front of Walk	S/O	South of
GAR	Garage	TP	Telephone Pole
HDWL	Head Wall	USC&GS	US Coast and Geodetic
_			Survey
HSE	House	USGS	US Geological Survey
HWY	Highway	WK	Walk
INT	Intersection	W/O	West of
IP	Iron Pipe		

COUNTY KERN COUNTY LANCASTER LANCASTER LANC WEST LANCASTER LANC PALMDALE LLANO VENTURA COUNTY MALIBU PACIFIC OCEAN

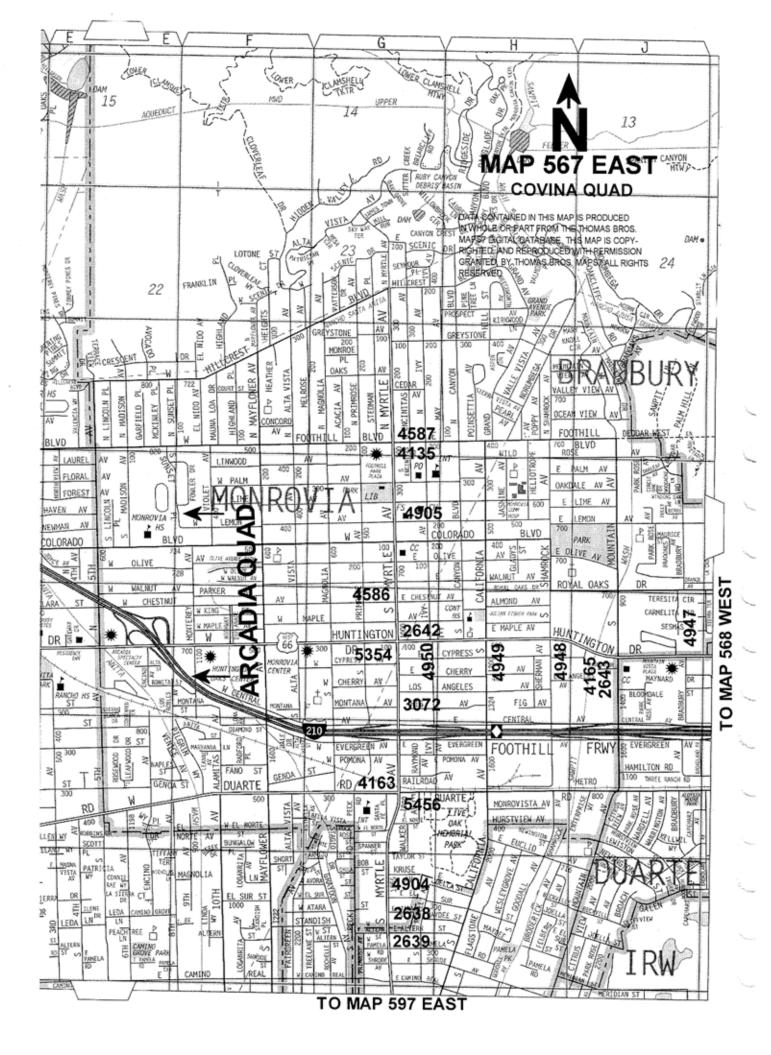


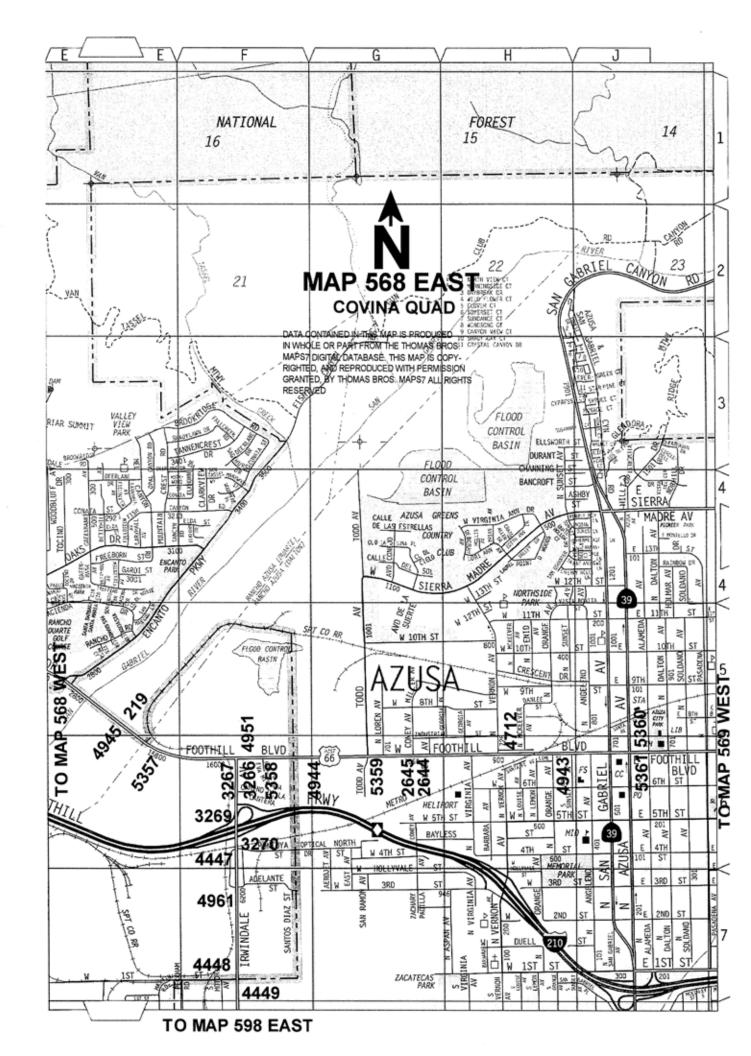
COVINA QUAD INDEX

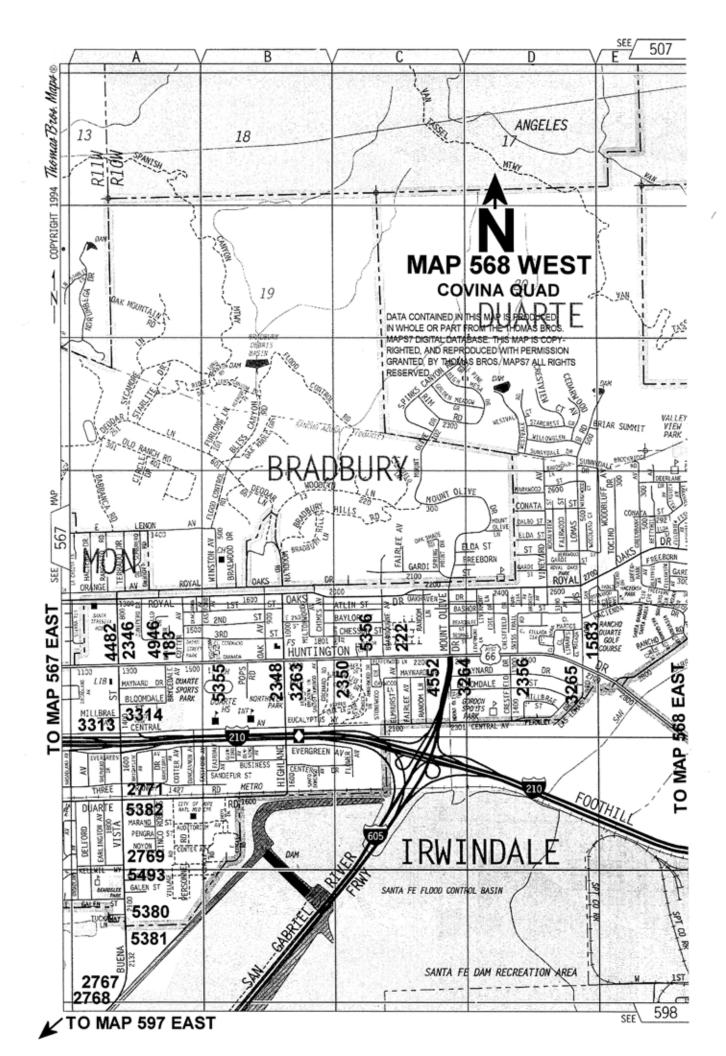


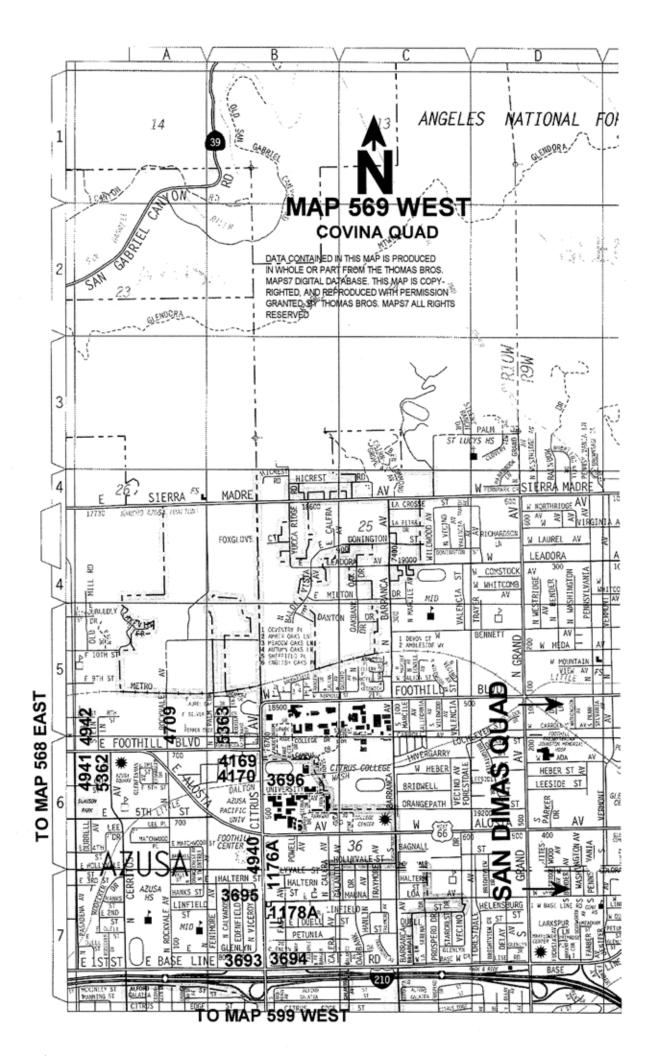
NUMBERS REFER TO THOMAS BROS PAGE NUMBERS.

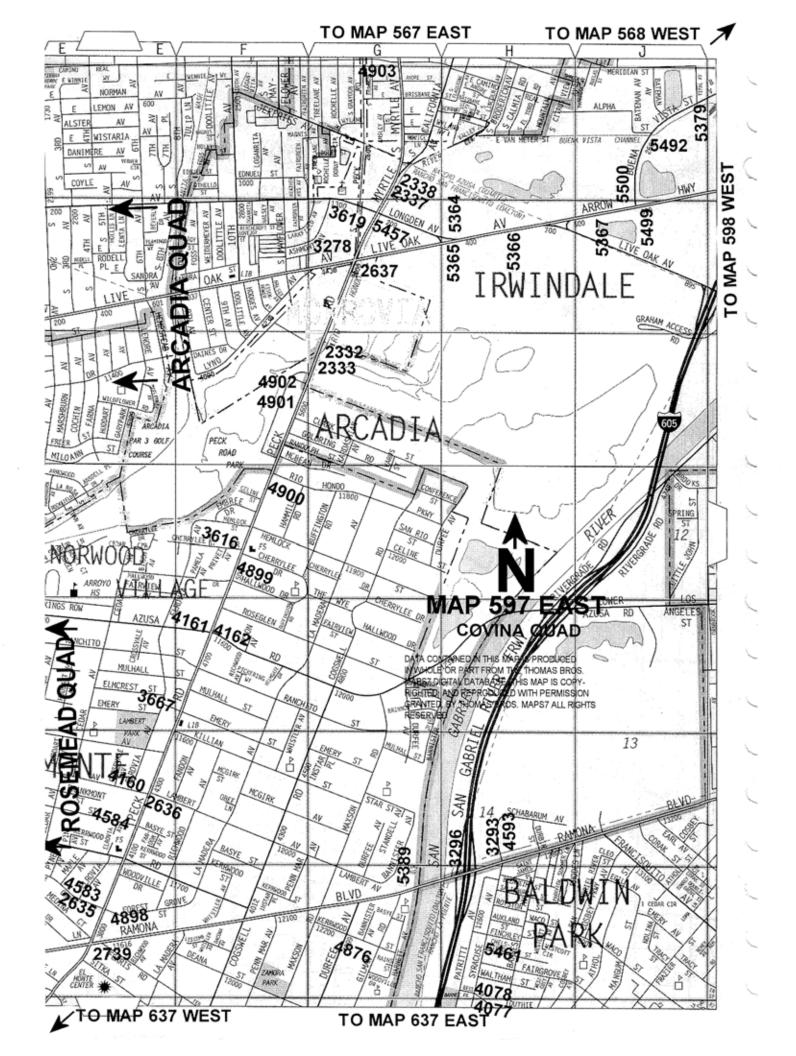
> EACH THOMAS BROS PAGE IS DIVIDED INTO TWO INDEX PAGES EAST AND WEST

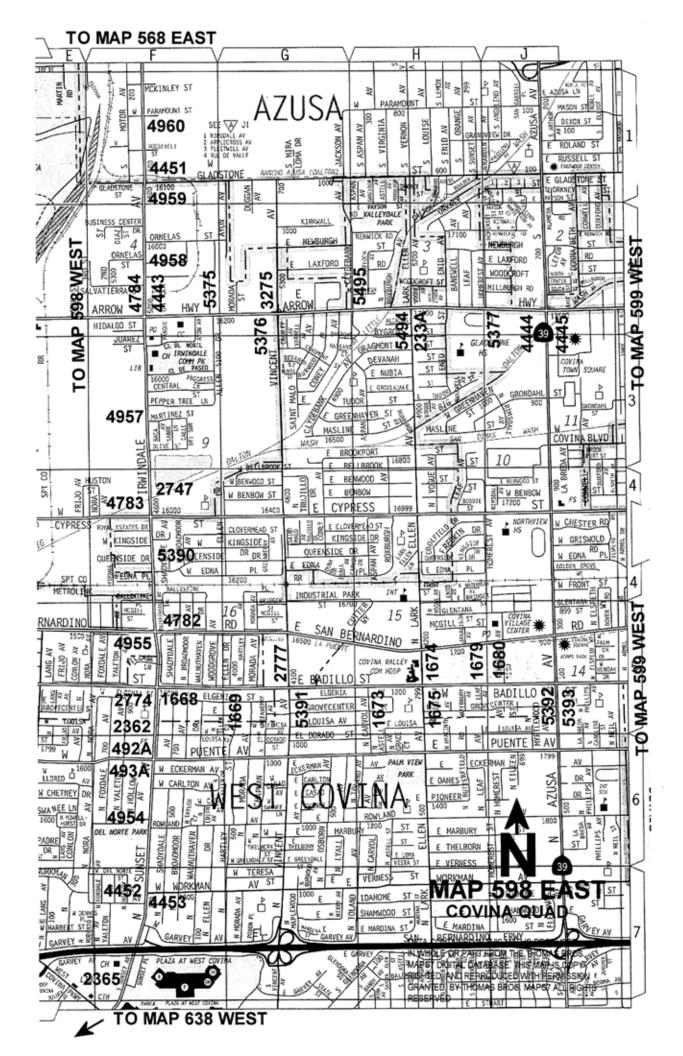


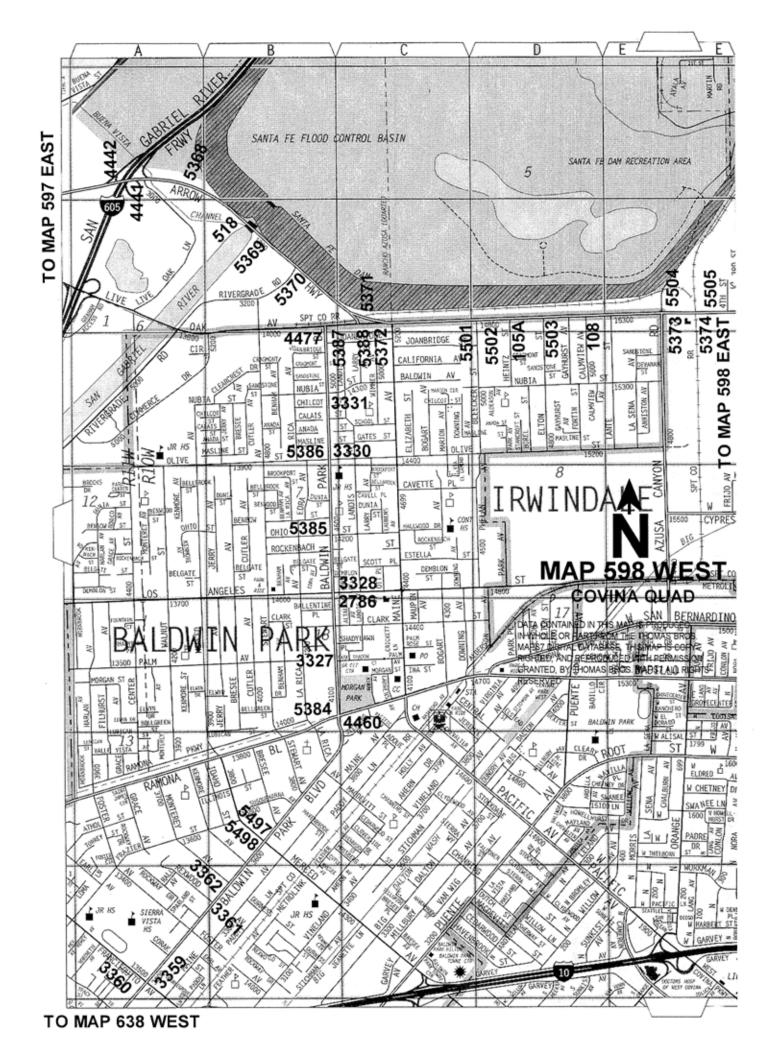




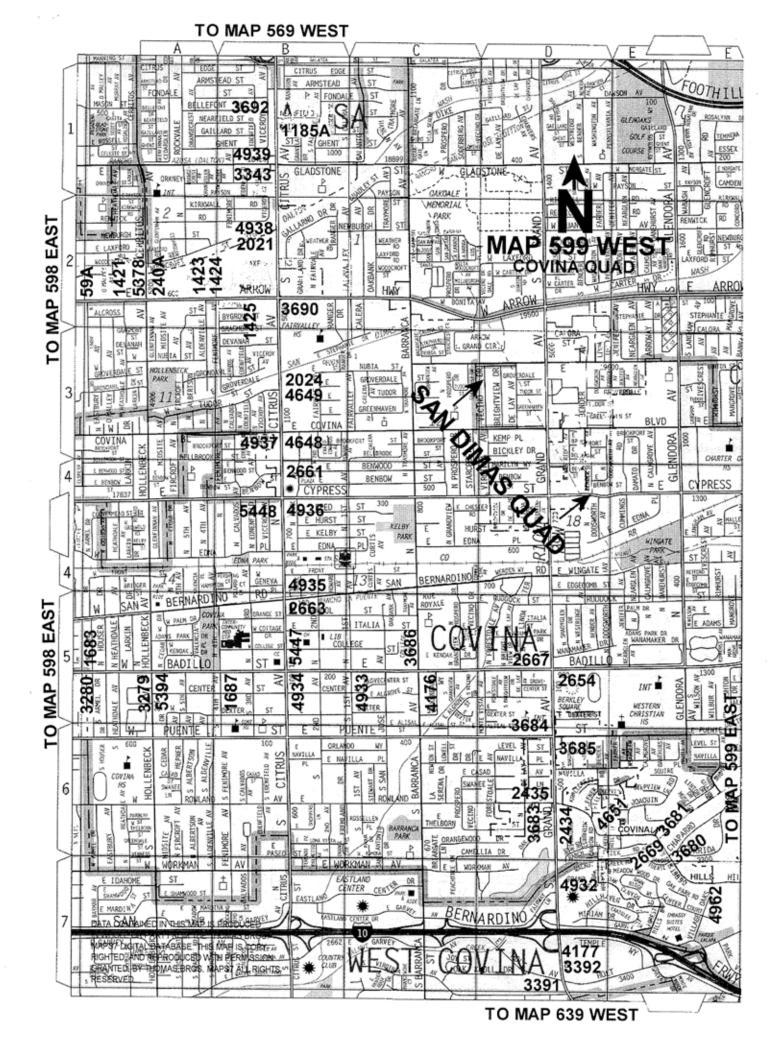


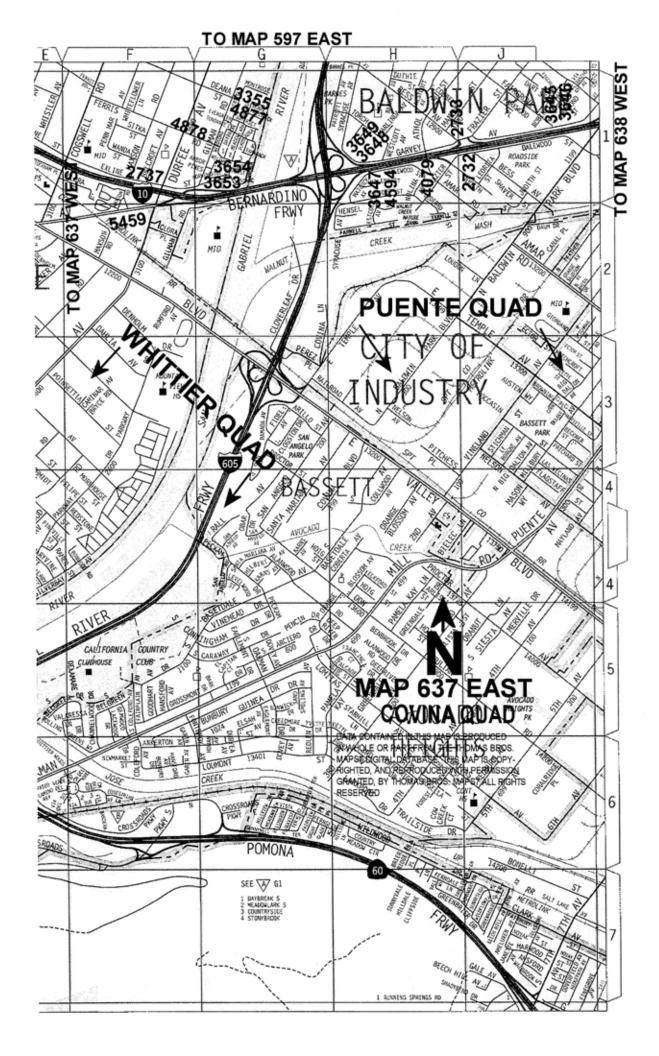


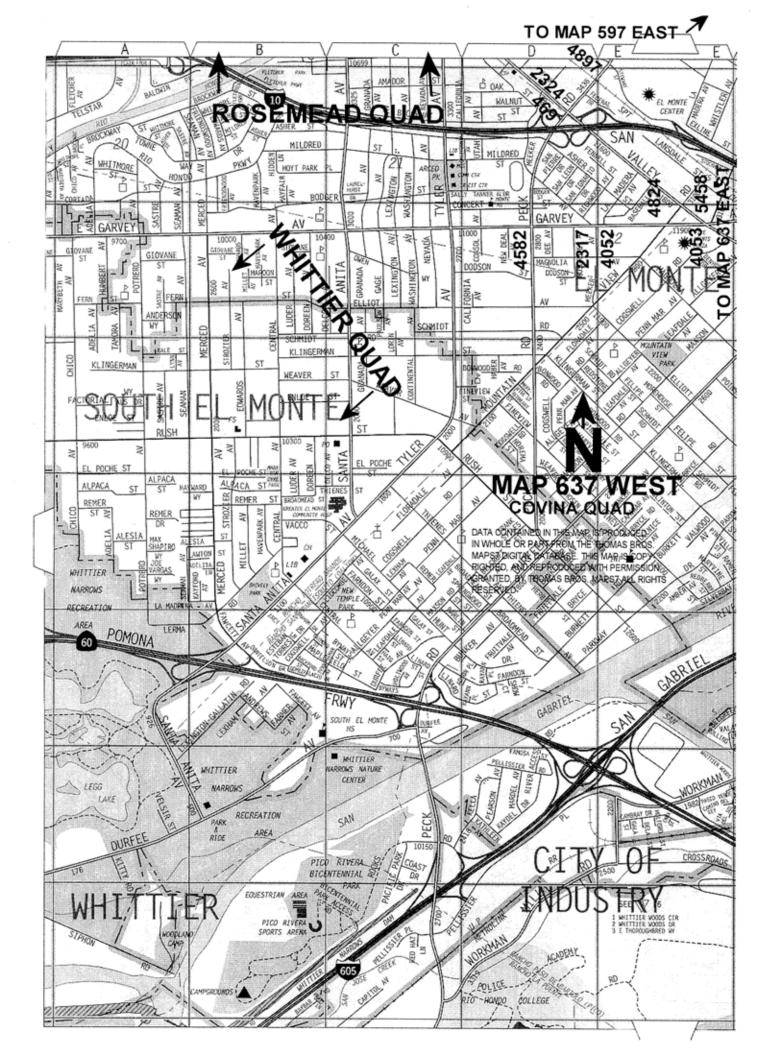


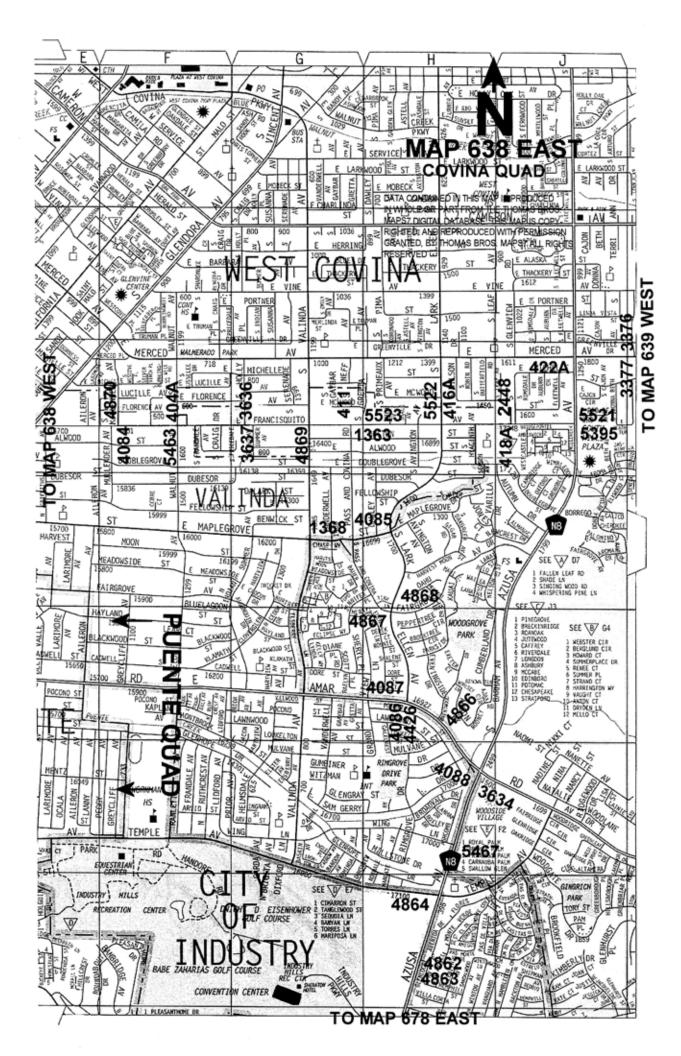


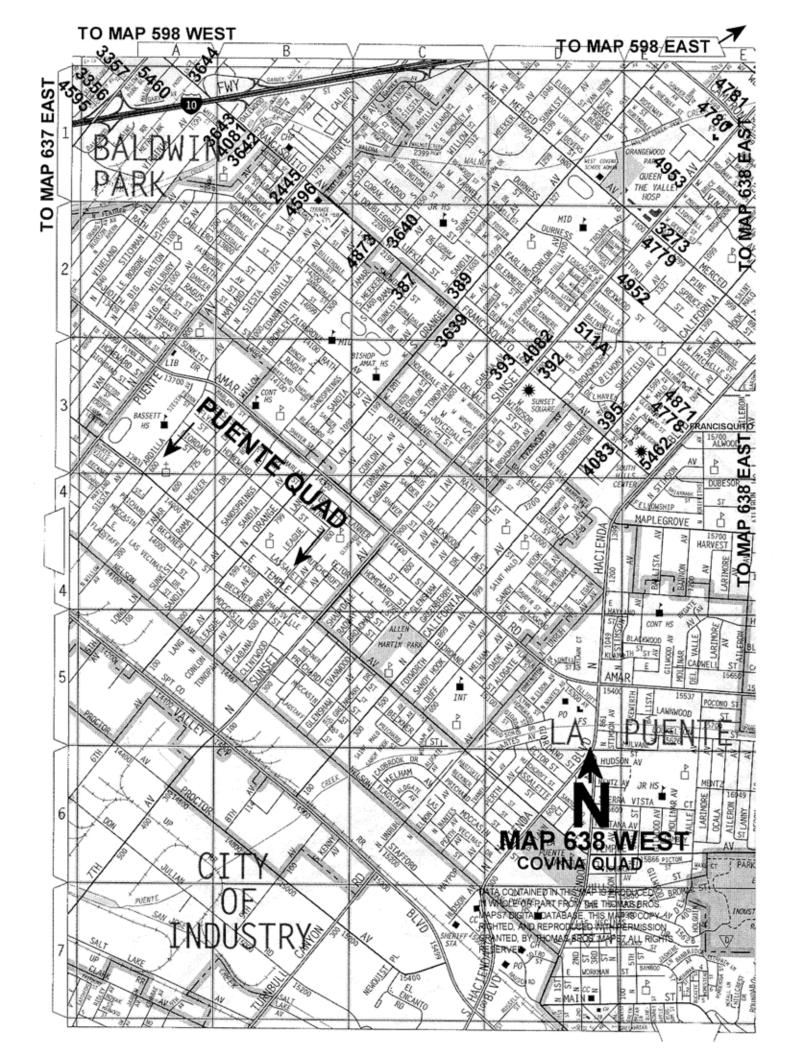


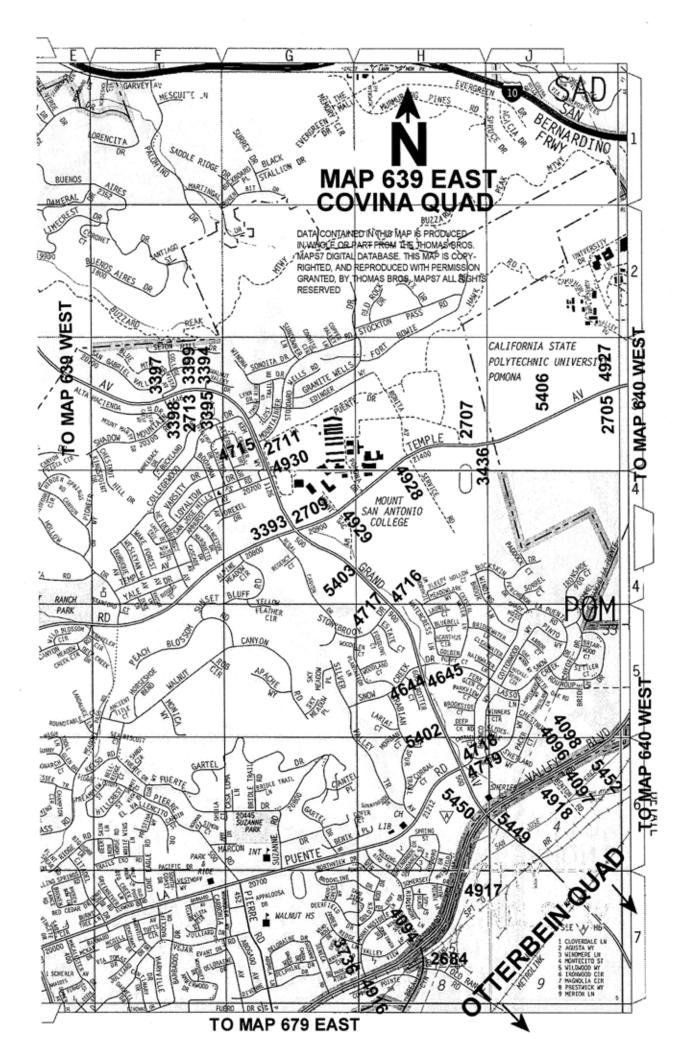


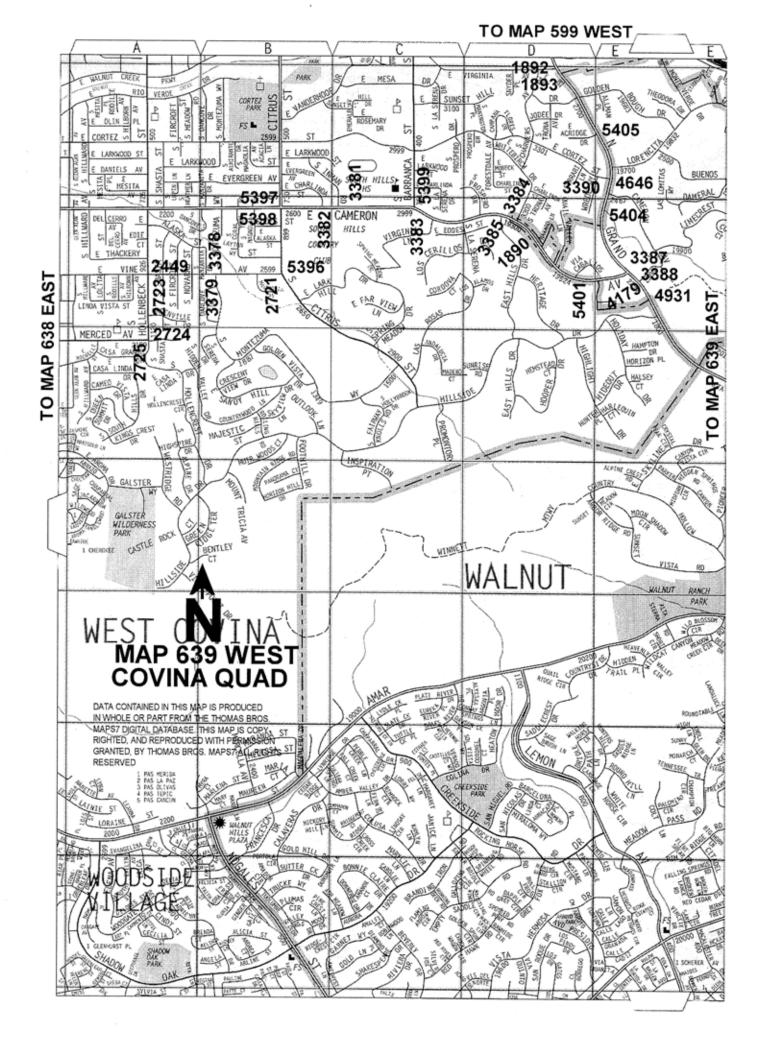


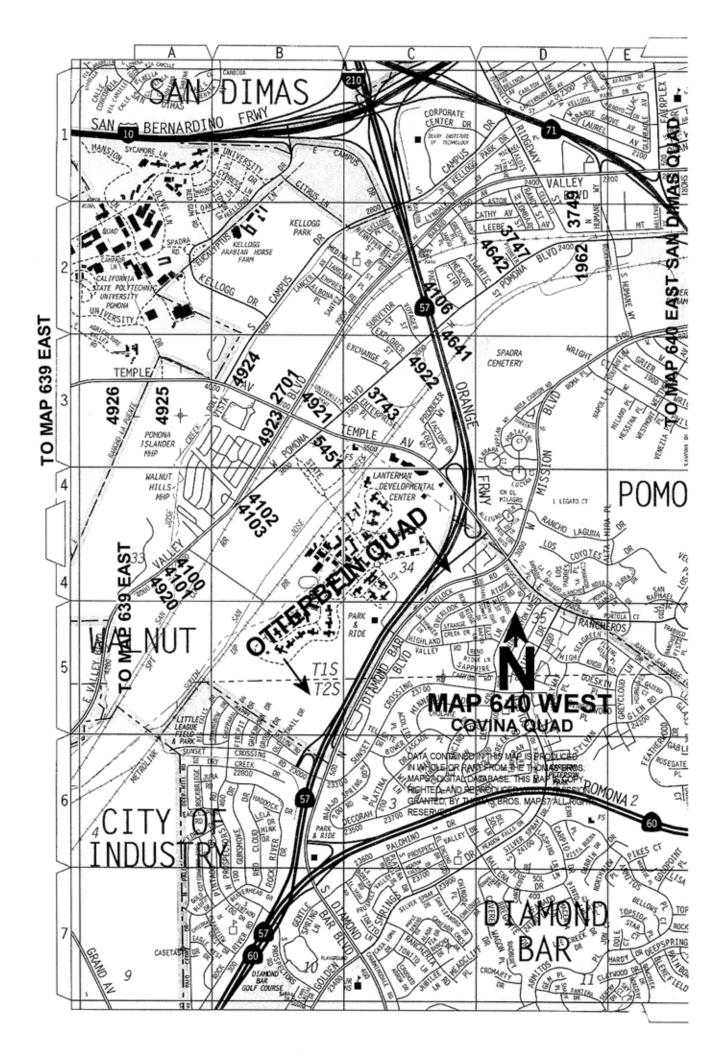


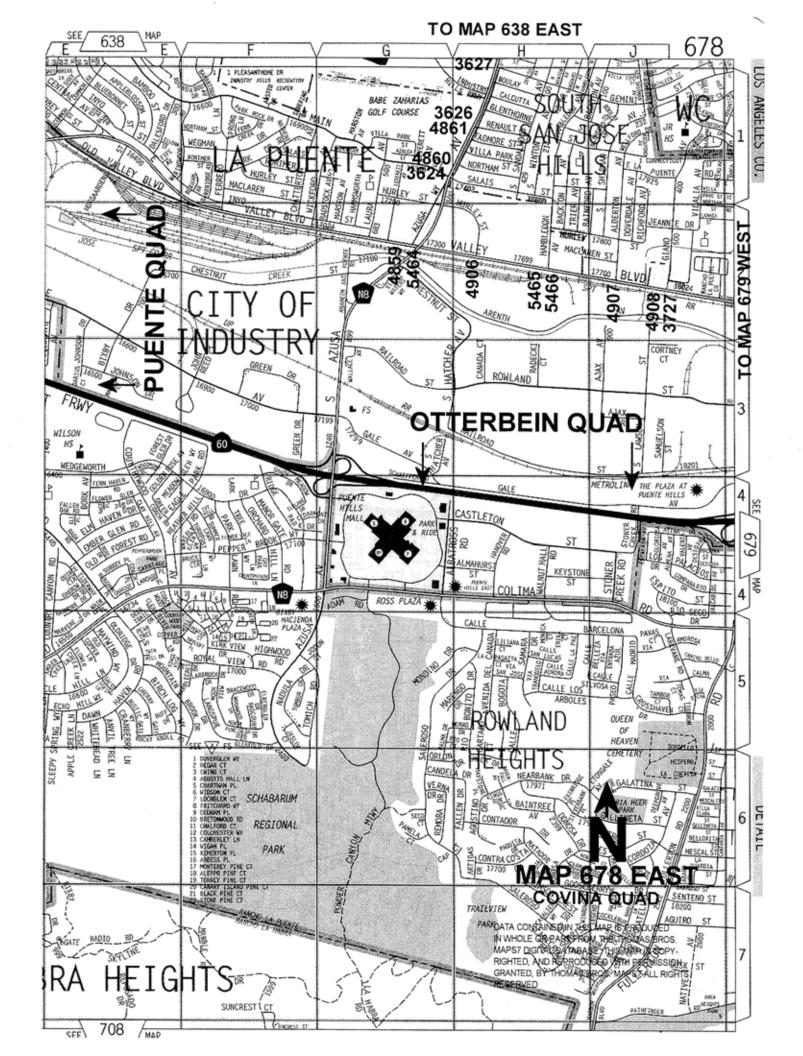


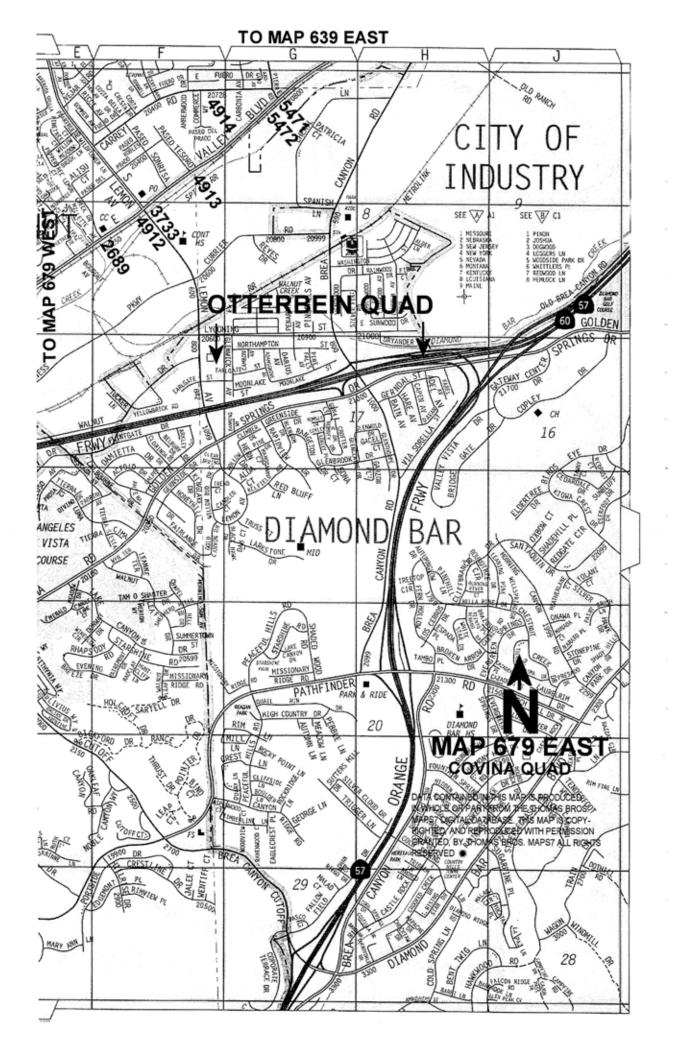


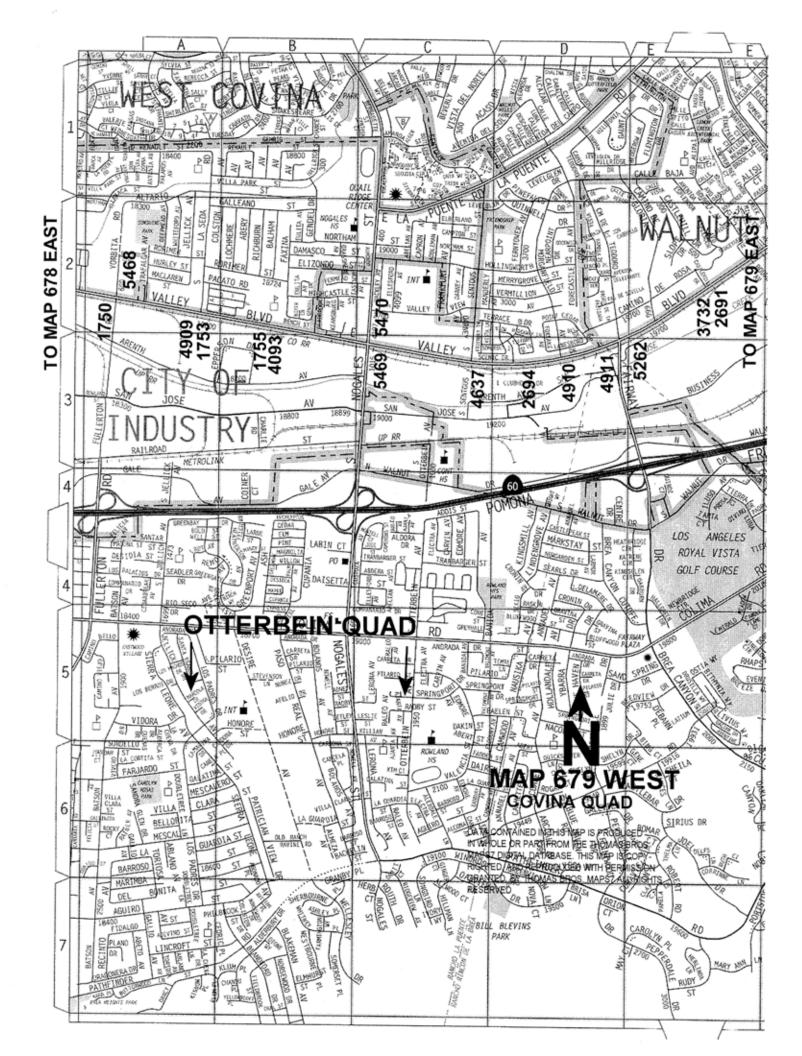












QUAD YEAR	ELEV FOOT/METER	DESCRIPTION	BM N	UMBER
COVINA (2005)	532.951 L&T IN C 162.444	TR CB RET @ SW COR ARROW HWY & ARMEL DR (MKD BM)	G	59A
COVINA (2005)		MON FLUSH IN CONC SLAB @ SE COR ARROW HWY & ST 16.5M(54FT) S/O & 10.5M(34FT) E/O C/L INT MKD (AZUSA	G	105A
COVINA (2005)		ONC RET WALL 15M(49FT) S/O C/L ARROW HWY 15M(49FT) DRWY TO HSE #15250 (70M(230FT) W/O C/L LANTE ST)	G	108
BASELINE (2005)	508.724 L&N IN E 155.060 BRYCED	CB 1M(3.3FT) S/O BCR @ SE COR HUNTINGTON DR & ALE AVE	G	183
BASELINE (2005)		B IN SE COR BRIDGE OVER SAN GABRIEL RIVER 6.5M(21FT) HUNTINGTON DR & 277M(0.2MI) E/O ENCANTO PKWY MKD	G	219
BASELINE (2005)	534.957 L&T IN E 163.055 ELMHUR	CB 1M(3.3FT) S/O BCR @ SE COR HUNTINGTON DR & ST AVE	G	222
COVINA (2005)		MON IN CONC FLUSH @ SE COR LARK ELLEN AVE & ARROW 5M(44FT) S/O & 13.5M(44FT) E/O C/L INT MKD (RM NO2 AZUSA		233A
COVINA (2005)	548.471 RDBM T <i>F</i> 167.174 HOLLENI	AG E CB 2M(6.5FT) S/O BCR @ SE COR ARROW HWY & BECK AVE	G	240A
BASELINE (2005)		AG IN N CB FRANCISQUITO AVE 600MM(2FT) E/O BCR) N/O C/L & 17.5M(57FT) E/O C/L RAMA RD	G	387
BASELINE (2005)		CB ORANGE AVE 600MM(2FT) S/O BCR 5.5M(18FT) E/O C/L & T) S/O C/L FRANCISQUITO AVE	G	389
BASELINE (2005)		AG IN N CB CUL-DE-SAC 2M(6.5FT) E/O C/L PROD SERV RD T) S/O C/L FRANCISQUITO AVE & 17M(56FT) W/O C/L SUNSET	G	392
BASELINE (2005)		CB NR E ND C B 2M(6.5FT) ELY BCR 9M(30FT) SLY C/L SQUITO AVE & 24.5M(80FT) ELY C/L SUNSET AVE	G	393
BASELINE (2005)		CB E END C. B. 1M(3.3FT) E/O BCR 9M(30FT) S/O C/L SQUITO AVE & 17M(56FT) W/O C/L CALIFORNIA AVE	G	395
BASELINE (2005)		PK IN N CB 1M(3.3FT) E/O BCR @ NE COR WALNUT AVE & SQUITO AVE MKD (AZ 202)	G	404A
BASELINE (2005)	409.530 L&BN IN 124.825 PASS & 0	S CB 3M(9.8FT) E/O BCR @ SE COR FRANCISQUITO AVE & COVINA RD	G	411
COVINA (2005)	434.235 RE TAG # 132.355 AVE & LA	#1797 IN S CB 1M(3.3FT) W/O BCR @ SE COR FRANCISQUITO ARK ELLEN AVE	G	416A
COVINA (2005)	468.464 RAMSET 142.788 MERCED	IN S CB 2M(6.6FT) W/O BCR @ SW COR AZUSA AVE & AVE	G	422A
BASELINE (2005)		ASH IN W END C. B. 1M(3.3FT) E/O BCR VALLEY BLVD T) N/O C/L & 20M(65FT) E/O C/L PECK RD	G	469

QUAD YEAR	DESCRIPTION I ELEV FOOT/METER	BM N	IUMBER
COVINA (2005)	409.609 L&BN IN S CB 1M(3.3FT) E/O BCR @ SW COR SUNSET AVE & PUENTE 124.849 AVE	G	492A
COVINA (2005)	409.012 BT SPK IN E CB 6M(20FT) S/O BCR @ SE COR SUNSET AVE & PUENTE 124.667 AVE	G	493A
COVINA (2005)	350.256 L&T IN S CB 300MM(1FT) W/O BCR @ SW COR SUNSET AVE & 106.758 FARLINGTON ST	G	511A
COVINA (2005)	435.777 L&T IN CONC ABUT @ NW COR ARROW HWY BRIDGE OVER SANTA 132.825 FE DAM SPILLWAY 7.5M(24.6FT) N/O C/L (1FT N/O CF)	G	518
BASELINE (2005)	618.932 L&SPK IN E CB 3M(9.8FT) S/O BCR @ SE COR CITRUS AVE & ALOSTA 188.651 AVE	G	1176A
BASELINE (2005)	611.701 RDBM TAG N CB 2M(6.5FT) E/O BCR @ NE COR CITRUS AVE & MAUNA 186.447 LOA AVE	G	1178A
BASELINE (2005)	594.125 L&BR IN S CB 300MM(1FT) E/O BCR @ SE COR CITRUS AVE & 181.090 NEARFIELD ST	G	1185A
BASELINE (2005)	407.617 CS MON IN WELL 340MM(1.1FT) DN ON C/L FRANCISQUITO AVE 124.242 3M(10FT) W/O C/L PASS & COVINA RD	G	1363
BASELINE (2005)	430.548 L&BN IN S CB 600MM(2FT) E/O BCR @ SE COR MAPLEGROVE ST & 131.231 PASS & COVINA RD	G	1368
COVINA (2005)	541.805 L&BN IN S CB ARROW HWY SERV RD 75M(246FT) W/O BCR 5M(16.4FT 165.143 S/O C/L & 39M(128FT) W/O C/L HEATHDALE AVE) G	1421
COVINA (2005)	564.383 L&T IN N CB SERV RD 10M(32.8FT) W/O BCR @ SW COR FENIMORE 172.024 AVE & ARROW HWY 3M(10FT) N/O & 21M(69FT) W/O C/L INT (SEVR RD)	G	1423
COVINA (2005)	564.091 L&BN IN S CB SERV RD 600MM(2FT) W/O BCR @ SW COR FENIMORE 171.935 AVE & ARROW HWY	G	1424
COVINA (2005)	571.723 L&BN IN S CB ARROW HWY 1M(3.3FT) E/O PP #1051088E 13M(43FT) 174.262 S/O C/L & 160M(525FT) E/O C/L FENIMORE AVE	G	1425
BASELINE (2005)	787.606 MWD BR MON IN HDWL 2.5M(8FT) N/O N RAIL SPRR 23M(75FT) S/O C/L 240.063 MT VERNON AVE & 105M(0.1MI) ELY/O C/L ROSELAWN ST MKD (62D 1933)	G	1469
BASELINE (2005)	578.271 RDBM TAG IN W CB 300MM(1FT) S/O BCR @ SW COR HUNTINGTON 176.258 DR & LAS LOMAS DR	G	1583
COVINA (2005)	416.689 SQ HD SPK IN N CB BADILLO ST (SERV RD) 12M(39.4FT) E/O BCR 127.007 23M(75.5FT) N/O C/L & 35M(115FT) E/O C/L IRWINDALE AVE	G	1668
COVINA (2005)	424.807 BT SPK E CB 2M(6.5FT) N/O BCR 33M(108FT) N/O C/L BADILLO ST & 129.482 4.6M(15.1FT) E/O C/L ELLEN DR MKD (HV 76)	G	1669
COVINA (2005)	449.057 RDBM TAG IN E CB CARVOL AVE 6M(20FT) E/O C/L & 29M(95FT) N/O 136.873 C/L ELENIA AVE (S/O BADILLO ST)	G	1673
COVINA (2005)	460.801 RDBM TAG IN W CB 600MM(2FT) S/O BCR @ SW COR BADILLO ST & 140.453 LARK ELLEN AVE	G	1674

QUAD YEAR	ELEV FOOT/N	/	M N	UMBER
COVINA (2005)	141.457	L&T IN CONC WALK TO CHURCH 400MM(1.3FT) E/O SE COR OF W PLANTER 23M(75.5FT) N/O C/L BADILLO ST & 40.5M(133FT) E/O C/L LARK ELLEN AVE MKD (BM)	G	1675
COVINA (2005)		RDBM TAG IN W CB 10M(32.8FT) S/O BCR @ SW COR BADILLO ST & LEAF AVE	G	1679
COVINA (2005)		RDBM TAG N CB BADILLO ST 15M(49FT) N/O C/ L & 61M(200FT) E/O C/L PROD LEAF AVE @ BLDG #1085	G	1680
COVINA (2005)		RDBM TAG IN E CB 1M(3.3FT) S/O BCR @ SE COR BADILLO ST & ARMEL DR	G	1683
COVINA (2005)		RDBM TAG IN W CB 4M(13FT) S/O BCR @ SW COR BADILLO ST & FOURTH AVE	G	1687
BASELINE (2005)	126.418	L&BN IN CONC BASE 3M(9.8FT) W/O CF 1.5M(5FT) S/O BCR @ SW COR VALLEY BLVD & FULLERTON RD 24.5M(80FT) S/O & 13M(43FT) W/O C/L INT	G	1750
BASELINE (2005)	422.393 128.746	L&T IN E CB 3.5M(11.5FT) N/O BCR @ NE COR VALLEY BLVD & LA SEDA RD	G	1753
BASELINE (2005)		RDBM TAG IN N CB VALLEY BLVD @ W END C. B. 13M(43FT) N/O C/L & 21M(69FT) E/O C/L ELY MOST DRWY TO BLDG #18711	G	1755
COVINA (2005)	197.997	RDBM TAG IN W CB (PVT RD) 21.5M(70.5FT) N/O BCR 3M(10FT) W/O C/L & 43M(141FT) N/O C/L INT CAMERON AVE 250M(820FT) E/O WHITEBIRCH RD	G	1890
BASELINE (2005)		L&T IN W CB 300MM(1FT) N/O BCR @ NW COR SUNSET HILL DR & GRAND AVE	G	1892
BASELINE (2005)		L&BN IN W CB GRAND AVE 13M(42.7FT) W/O C/L & 131M(430FT) S/O C/L SUNSET HILL DR (5M(16.4FT) S/O C/L DRWY TO HSE #323)	G	1893
BASELINE (2005)	235.721	RD MON IN HDWL 24M(79FT) N/O C/L POMONA BLVD 3M(10FT) S/O S RAIL SPRR 4M(13FT) E/O C/L RIDGEWAY ST PROD & 27.5M(90FT) S/O C/L MT VERNON AVE	G	1962
BASELINE (2005)	178.920	FC MON IN WINGWALL @ SW COR BRIDGE OVER BIG DALTON WASH 11.5M(37.7FT) W/O C/L CITRUS AVE & $402M(0.3MI)$ S/O C/L GLADSTONE ST MKD (BM 81-39)		2021
BASELINE (2005)		L&SPK IN W CB CITRUS AVE 13.5M(44.3FT) W/O C/L & 17.5M(57.4FT) N/O N END BRIDGE OVER SAN DIMAS WASH (NR C. B.)	G	2024
BASELINE (2005)	282.780 86.192	L&BN IN S CB 1M(3.3FT) E/O BCR @ SE COR GARVEY AVE & MEEKER AVE	G	2317
BASELINE (2005)	86.882	CS MON IN WELL 450MM(1.5FT) N/O N CF VALLEY BLVD 300MM(1FT) E/O BCR 12.5M(41FT) N/O C/L & 19.5M(64FT) E/O C/L PECK RD MKD (BM 15-1 1952) NR W END C. B.	G	2324
BASELINE (2005)		FC MON IN N END OF BRIDGE 12M(40FT) W/O C/L PECK RD & 305M(0.2MI) N/O CLARK ST MKD (BM 67-75 1959)	G	2332
BASELINE (2005)		RDBM TAG IN CONC CH WALL 1.5M(5FT) E/O CF @ NE COR BRIDGE 13.5M(44FT) E/O C/L PECK RD & 305M(0.2MI) N/O C/L CLARK ST	G	2333

QUAD YEAR	ELE\ FOOT/	DESCRIPTION B METER	M N	UMBER
BASELINE (2005)		L&T IN E CB MYRTLE AVE 12M(39.4FT) E/O C/L & 11.5M(37.7FT) S/O BCR OF ISLAND 20M(65.6FT) S/O C/L CALIFORNIA AVE EXIT	G	2337
BASELINE (2005)		FC TAG IN W CB 1.5M(5FT) S/O NLY MOST C. B. 12M(40FT) W/O C/L MYRTLE AVE & 16M(52.5FT) N/O C/L PROD CALIF AVE W	G	2338
BASELINE (2005)		CSBM MON 1M(3.3FT) S/O S CF 2.5M(8.2FT) E/O BCR @ SE COR BUENA VISTA ST & HUNTINGTON DR 20M(65FT) E/O & 13.5M(44FT) S/O C/L INT MKD (BM 11-14A 1956)	G	2346
BASELINE (2005)		RDBM TAG IN S CB 600MM(2FT) W/O BCR @ SW COR HIGHLAND AVE & HUNTINGTON DR	G	2348
BASELINE (2005)		USC&GS MON IN WELL 600MM(2FT) DN 600MM(2FT) S/O CF HUNTINGTON DR 13.5M(44FT) S/O C/L & 142M(0.1MI) E/O C/L SANTO DOMINGO AVE MKD (F-96 1931) @ SMALL WASH	G	2350
BASELINE (2005)		RDBM TAG IN S CB 5.5M(18FT) E/O BCR @ SE COR HUNTINGTON DR & CRESTFIELD DR	G	2356
COVINA (2005)		RDBM TAG IN W CB IRWINDALE AVE 12M(40FT) W/O C/L NR CITY BOUNDRY LINE WEST COVINA OPP HSE #760 (244M(800FT) N/O PUENTE AVE)	G	2362
COVINA (2005)		RDBM TAG IN E CB SUNSET AVE @ N END C. B. 12M(39FT) E/O C/L & 114M(375FT) N/O C/L WEST COVINA PKWY @ BLDG #652	G	2365
BASELINE (2005)		RDBM TAG IN E CB 300MM(1FT) N/O BCR @ NE COR GRAND AVE & COVINA HILLS RD	G	2434
BASELINE (2005)		CS TAG IN W CB 300MM(1FT) S/O BCR @ NW COR GRAND AVE & ROWLAND AVE	G	2435
BASELINE (2005)		RDBM TAG IN N CB FRANCISQUITO AVE 11M(36FT) W/O BCR 9M(30FT) N/O C/L & 34.5M(113FT) W/O C/L PUENTE AVE	G	2445
COVINA (2005)		L&T IN N CB 300MM(1FT) E/O BCR @ NE COR FRANCISQUITO AVE & GLENVIEW RD	G	2448
COVINA (2005)	512.033 156.068	L&T IN W CB HOLLENBECK ST 300MM(1FT) N/O BCR @ NW COR VINE AVE	G	2449
BASELINE (2005)		CS MON IN WELL 300MM(1FT) E/O CF @ SE COR PECK RD & FORREST GROVE ST 22M(72FT) S/O & 12.5M(41FT) E/O C/L INT MKD (BM 15-2A 1963)	G	2635
BASELINE (2005)		CS MON FL IN CONC LT BASE 3.5M(11.5FT) W/O W CF @ SW COR PECK RD & LAMBERT AVE 15.5M(51FT) W/O & 12M(39FT) S/O C/L INT MKD (15-3A 1963 RE 5869)	G	2636
BASELINE (2005)		FC MON IN S END W WINGWALL OF BRIDGE @ SE COR PECK RD & LIVE OAK ST 25M(82FT) E/O & 14.5M(47FT) S/O C/L INT MKD (67-76 1959)	G	2637
BASELINE (2005)	389.176 118.621	L&SPK IN W CB 2M(6.5FT) S/O BCR @ SW COR MYRTLE AVE & ALTERN ST	G	2638

QUAD YEAR	ELE FOOT	DESCRIPTION E /METER	3M N	UMBER
BASELINE (2005)	389.874 118.834	L&SPK IN S CB 3M(10FT) E/O BCR @ SE COR MYRTLE AVE & ALTERN ST	G	2639
BASELINE (2005)		CSBM MON IN E END C. B. 21M(69FT) E/O BCR @ SE COR MYRTLE AVE & HUNTINGTON DR MKD (BM 11-10A 1962)	G	2642
BASELINE (2005)		US ARMY CORP OF ENGR BR DISC IN N CB @ CTR OF BRIDGE 12.5M(41FT) N/O C/L HUNTINGTON DR & 137M(0.1MI) W/O C/L MOUNTAIN AVE MKD (CORP OF ENGR)	G	2643
BASELINE (2005)		L&BR IN CB RET 1.5M(5FT) S/O BCR @ NW COR FOOTHILL BLVD & CONEY AVE	G	2644
BASELINE (2005)		L&BR IN CB RET 1.5M(5FT) S/O BCR @ NE COR FOOTHILL BLVD & CONEY AVE	G	2645
BASELINE (2005)		CSBM MON IN WINGWALL OF BRIDGE @ NE COR GRAND AVE & BADILLO ST 19.5M(64FT) N/O & 16M(52.5FT) E/O C/L INT MKD (BM 17-8E 1963)	G	2654
BASELINE (2005)		USC&GS BR CAP IN S END C. B. 12.5M(41FT) E/O & 10.5M(34.4FT) S/O C/L INT CITRUS AVE & BENBOW ST MKD (K 1149 1961)	G	2661
BASELINE (2005)		RDBM TAG E CB 3.5M(11.5FT) N/O BCR @ NE COR CITRUS AVE & SAN BERNARDINO RD	G	2663
BASELINE (2005)		RDBM TAG IN S CB 1.5M(5FT) W/O BCR @ SW COR GRAND AVE & BADILLO ST (IN C. B.)	G	2667
COVINA (2005)		CS MON IN WELL 300MM(1FT) DN 6M(20FT) W/O & 3M(10FT) N/O C/L INT COVINA HILLS RD & HOLT AVE MKD (BM 17-13 1952 RE 63)	G	2671
BASELINE (2005)		RDBM TAG IN CONC FTG OF 125MM(4IN) IP GUARD FOR 600MM(2FT) WATER LINE 49M(161FT) E/O C/L BREA CYN RD & 35.5M(116FT) S/O C/L VALLEY BLVD	G	2684
BASELINE (2005)		FC BM MON IN E END HDWL 21.5M(70.5FT) S/O C/L VALLEY BLVD & 61.5M(200FT) W/O C/L PROD LEMON CREEK DR MKD (BM 102-14 1956)	G	2689
BASELINE (2005)		RDBM TAG IN N CB VALLEY BLVD 300MM(1FT) E/O BCR 12.5M(41FT) N/O C/L & 23M(75.5FT) E/O C/L CASTLEHILL RD	G	2691
BASELINE (2005)		RDBM TAG IN NW COR OF 3FTX3FT CONC PAD FOR VENT PIPE 17.5M(57FT) S/O C/L VALLEY BLVD & 213M(0.1MI) E/O C/L SENTOUS AVE	G	2694
COVINA (2005)		RDBM TAG IN N CB TEMPLE AVE 3.5M(11.5FT) W/O BCR 12M(39FT) N/O C/L & 22M(72FT) W/O C/L VALLEY BLVD	G	2701
COVINA (2005)		RDBM TAG IN N CB TEMPLE AVE 13.5M(44FT) N/O C/L ON CREST OF HILL @ C/L CATTLE UNDERPASS 763M(0.5MI) W/O UNIVERSITY DR	G	2705
COVINA (2005)		RDBM TAG IN NOSE OF ISLE 3M(10FT) N/O C/L TEMPLE AVE & 10.5M(34.4FT) W/O C/L ENT TO MT SAC STADIUM 1.3K(0.8MI) E/O GRAND AVE	G	2707
BASELINE (2005)		RDBM TAG IN CB @ NOSE OF ISLE 1.5M(5FT) E/O C/L GRAND AVE & 18.5M(60.7FT) N/O C/L TEMPLE AVE	G	2709

QUAD YEAR	ELE FOOT/	V DESCRIPTION B METER	ΜN	UMBER
BASELINE (2005)		RDBM TAG IN CB @ NOSE OF ISLAND 1.5M(5FT) E/O C/L GRAND AVE & 17.7M(57FT) S/O C/L MOUNTAINEER RD	G	2711
BASELINE (2005)		CSBM IN N CB COLLEGE VISTA AVE E END C B 6M(20FT) N/O C/L & 27M(88.6FT) E/O C/L PROD SHADOW MTN DR MKD (BM 17-28 1963 RE 5869)	G	2713
COVINA (2005)		L&BN IN E CB CITRUS ST 9M(29.5FT) E/O C/L & 30.5M(100FT) N/O C/L PROD VINE AVE MKD (BM)	G	2721
COVINA (2005)		RAM SET IN S CB 2M(6.6FT) W/O BCR @ SW COR HOLLENBECK ST & VINE AVE	G	2723
COVINA (2005)		RDBM TAG IN N CB 300MM(1FT) W/O BCR @ NW COR HOLLENBECK ST & MERCED AVE	G	2725
BASELINE (2005)		RDBM TAG IN N CB GARVEY AVE 6M(20FT) N/O C/L & 19M(62FT) W/O C/L FRAZIER ST @ APPARENT WLY PROP LINE HSE#3011 @ PROD W/BOUND FRWY OFF RAMP	G	2732
BASELINE (2005)		RDBM TAG IN E BESS AVE 3M(10FT) N/O BCR 6M(20FT) E/O C/L & 10.5M(34FT) N/O C/L GARVEY AVE	G	2733
BASELINE (2005)	299.783 91.374	L&N IN W CB 300MM(1FT) N/O BCR @ NW COR EXLINE ST & DURFEE AVE	G	2737
BASELINE (2005)	298.453 90.969	L&BR IN N CB 13.5M(44FT) E/O BCR @ NE COR PECK RD & RAMONA BLVD	G	2739
COVINA (2005)		CSBM MON IN N END OF BRIDGE 1M(3.3FT) W/O CF 14M(46FT) W/O C/L IRWINDALE AVE & 114M(375FT) N/O C/L CYPRESS ST MKD (BM 16-2A 1963 RE 5869)	G	2747
COVINA (2005)		L&BR IN CTR OF HDWL 12M(39FT) W/O C/L BUENA VISTA ST & 451M(0.3MI) N/O C/L TIFAL AVE	G	2767
COVINA (2005)		FC BM MON IN CTR OF HDWL 18M(59FT) E/O C/L BUENA VISTA ST & 500M(0.3MI) N/O C/L TIFAL AVE MKD (BM 67-82)	G	2768
COVINA (2005)		RDBM TAG IN W CB 300MM(1FT) S/O BCR @ SW COR BUENA VISTA ST KELLWIL WAY	G	2769
COVINA (2005)	458.451 139.736	L&T IN E CB 2M(6.5FT) N/O BCR @ SE COR BUENA VISTA ST & DUARTE RD	G	2771
COVINA (2005)		RDBM TAG IN W CB 300MM(1FT) S/O BCR @ SW COR BADILLO ST & IRWINDALE AVE	G	2774
COVINA (2005)		L&BN IN CTR C. B. 13M(42.7FT) N/O BCR @ NW COR BADILLO ST & VINCENT AVE	G	2777
COVINA (2005)		CS MON IN NW COR C. B. @ NE COR BALDWIN PARK BLVD & LOS ANGELES ST 10M(33FT) N/O & 24M(79FT) E/O C/L INT MKD (BM 46-10A)	G	2786
BASELINE (2005)	472.844 144.123	L&N IN W CB 1.5M(5FT) N/O BCR @ NW COR MONTANA AVE & MYRTLE AVE	G	3072
BASELINE (2005)		CSBM MON IN N END C. B. 5.5M(18FT) S/O BCR @ SE COR HUNTINGTON DR & HIGHLAND AVE MKD (BM 11-15C 1968))	G	3263

QUAD YEAR	ELE ^v FOOT/	DESCRIPTION E METER	BM N	UMBER
BASELINE (2005)		L&SPK IN S CB 11.5M(37.7FT) E/O BCR @ SE COR HUNTINGTON & MT OLIVE DR	G	3264
BASELINE (2005)		RDBM TAG IN S CB 12M(39FT) E/O BCR @ SE COR LAS LOMAS DR & HUNTINGTON DR	G	3265
BASELINE (2005)		RDBM TAG IN W CB 1M(3.3FT) S/O BCR @ SW COR FOOTHILL BLVD & IRWINDALE AVE	G	3266
BASELINE (2005)		RDBM TAG IN E CB 1M(3.3FT) S/O BCR @ SE COR FOOTHILL BLVD & IRVINDALE AVE	G	3267
COVINA (2005)		RDBM TAG IN W CB IRWINDALE AVE 13M(43FT) W/O C/L & 600 MM(2FT) N/O NW COR BRIDGE OVER 210 FRWY	G	3269
COVINA (2005)		RDBM TAG W CB IRWINDALE AVE 13M(43FT) W/O C/L 600MM(2FT) S/O SW COR BRIDGE OVER RR TRACKS & ACCESS RD (107M(351FT) S/O 210 FRWY)	G	3270
COVINA (2005)		RDBM TAG IN W CB 600MM(2FT) N/O BCR @ NW COR SUNSET AVE & MERCED AVE	G	3273
COVINA (2005)	476.364 145.196	L&T NR CTR CB RET @ SE COR ARROW HWY & VINCENT AVE	G	3275
BASELINE (2005)	356.109 108.542	L&BN IN N CB 600MM(2FT) E/O BCR @ NE COR PECK RD & LIVE OAK AVE	G	3278
COVINA (2005)		RDBM TAG IN N CB 1M(3.3FT) W/O BCR @ NW COR HOLLENBECK AVE & BADILLO ST	G	3279
COVINA (2005)		RDBM TAG IN N CB 1M(3.3FT) W/O BCR @ NW COR BADILLO ST & ARMEL DR	G	3280
BASELINE (2005)		RDBM TAG IN CB RET 1M(3.3FT) E/O BCR @ SW COR RAMONA BLVD & SYRACUSE AVE	G	3293
BASELINE (2005)		L&BN IN S CB RAMONA BLVD 8M(26FT) S/O & 1M(3.3FT) W/O E END OF BRIDGE OVER SAN GABRIEL RIVER (MKD BM)	G	3296
COVINA (2005)		RDBM TAG IN N CB 1M(3.3FT) W/O BCR @ NW COR BUENA VISTA ST & CENTRAL AVE 7.5M(24.6FT) N/O & 24.5M(80FT) W/O C/L INT	G	3313
COVINA (2005)		L &N IN N CB 2M(6.5FT) E/O BCR @ NE COR BUENA VISTA ST & CENTRAL AVE 7.5M(24.6FT) N/O & 20.5M(67FT) E/O C/L INT STAMPED (BM)	G	3314
COVINA (2005)		L&T IN W CB BALDWIN PARK AVE 11.5M(38FT) W/O C/L ON C/L PROD SHADYLAWN PLACE	G	3327
COVINA (2005)		RDBM TAG IN W CB 1M(3.3FT) S/O BCR @ SW COR BALDWIN PARK BLVD & LOS ANGELES ST	G	3328
COVINA (2005)		RDBM TAG 1.5M(5FT) S/O BCR @ SE COR BALDWIN PARK BLVD & OLIVE ST	G	3330
COVINA (2005)		RDBM TAG IN E CB 1M(3.3FT) N/O BCR @ NE COR BALDWIN PARK BLVD & NUBIA ST	G	3331

QUAD YEAR	ELEV FOOT/MET		BM N	UMBER
BASELINE (2005)		CAP IN CB 19M(62.3FT) N/O BCR @ NW COR GLADSTONE AVE & RUS AVE MKD (AZUSA BM 66-11) NR N END C. B.	G	3343
BASELINE (2005)	308.242 RDE 93.952 DEA	BM TAG IN N CB 600MM(2FT) W/O BCR @ NW COR GILMAN RD & ANA ST	G	3355
BASELINE (2005)		BM TAG IN S CB WACO ST 600MM(2FT) E/O BCR 6M(20FT) S/O C/L &BM(46FT) E/O C/L GARVEY AVE	G	3356
BASELINE (2005)		BM TAG IN E CB GARVEY AVE 600MM(2FT) S/O BCR 6M(20FT0 E/O & 14M(46FT) S/O C/L TRACY ST	G	3357
BASELINE (2005)		BM TAG IN CB RET 3M(9.8FT) N/O BCR 13M(43FT) W/O C/L BALDWIN RK BLVD & 18M(59FT) S/O C/L FRANCISQUITO AVE	G	3359
BASELINE (2005)		BM TAG IN CB RET 3M(10FT) SLY/O BCR 12M(39FT) E/O C/L LDWIN PARK BLVD & 18M(59FT) N/O C/L FRANCISQUITO AVE	G	3360
COVINA (2005)		BM TAG IN E CB 12M(39.4FT) E/O C/L BALDWIN PARK BLVD & 26FT) S/O C/L PROD REXWOOD AVE	G	3361
COVINA (2005)		BM TAG IN W CB 12M(39.4FT) W/O C/L BALDWIN PARK BLVD & 5M(57FT) N/O C/L REXWOOD AVE	G	3362
COVINA (2005)	490.994 L &E 149.655	BR IN N CB @ BCR @ NW COR MERCED AVE & GLENN AVE	G	3376
COVINA (2005)	492.661 L&B 150.164	BR IN N CB @ BCR @ NE COR MERCED AVE & GLENN AVE	G	3377
COVINA (2005)	522.707 L&B 159.322 AVE	BR IN N CB 300MM(1FT) E/O BCR @ NE COR VINE AVE & MANZANITA E	G	3378
COVINA (2005)	520.895 RE 1 158.769 WY	TAG #1797 IN E CB 150MM(0.5FT) S/O BCR @ SE COR MONEZUMA & VINE AVE	G	3379
COVINA (2005)		BM TAG IN S CB CAMERON AVE 6M(20FT) S/O C/L & 28M(92FT) E/O PROD INMAN RD (@ HSE #2746)	G	3381
COVINA (2005)		BM TAG IN N CB CAMERON AVE 9M(29.5FT) N/O C/L &51M(167FT) C/L PROD INMAN RD @ W P/L SOUTH HILLS HIGH SCHOOL	G	3382
COVINA (2005)		BM TAG IN N CB 3.5M(11.5FT) W/O BCR @ NW COR CAMERON AVE ARRANCA ST	G	3383
COVINA (2005)		BM TAG IN W CB WHITEBIRCH DR 6M(20FT) W/O C/L & 27.5M(90FT) C/L CAMERON AVE	G	3384
COVINA (2005)		BM TAG IN E CB WHITEBIRCH DR 6M(20FT) E/O C/L & 27.5M(90FT) C/L CAMERON AVE	G	3385
BASELINE (2005)		BM TAG IN S CB CAMERON AVE (FR THE W) 2.5M(8.2FT) W/O BCR 5M(34FT) S/O C/L & 21.5M(70FT) W/O C/L GRAND AVE	G	3387
BASELINE (2005)		BM TAG IN E CB GRAND AVE 13M(42.7FT) E/O C/L & 9M(29.5FT) N/O PROD CAMERON AVE (FR THE W)	G	3388

QUAD YEAR	ELE\ FOOT/I		M N	UMBER
BASELINE (2005)		L&T IN E CB GRAND AVE 13M(42.7FT) E/O C/L & 3M(9.8FT) N/O C/L PROD CORTEZ ST	G	3390
BASELINE (2005)		RDBM TAG IN E CB 300MM(1FT) S/O BCR @ SE COR GRAND AVE & HOLT AVE	G	3391
BASELINE (2005)	162.393	RDBM TAG IN S CB 1.5M(5FT) W/O BCR @ SW COR GRAND AVE & HOLT AVE	G	3392
BASELINE (2005)		RDBM TAG IN CB @ S END C. B. 3.5M(11.5FT) S/O BCR @ SW COR GRAND AVE & AMAR RD	G	3393
BASELINE (2005)		RDBM TAG IN N CB GRAND AVE 1.5M(5FT) E/O BCR 13M(43FT) N/O C/L & 17M(55.8FT) E/O C/L WALNUT VALLEY DR	G	3394
BASELINE (2005)		RDBM TAG IN N CB GRAND AVE 1.5M(5FT) W/O BCR 13M(43FT) N/O C/L & 18M(59FT) W/O C/L WALNUT VALLEY DR	G	3395
BASELINE (2005)		RDBM TAG IN NW CB RET GRAND AVE 3M(9.8FT) E/O BCR 13M(43FT) N/O C/L & 21M(69FT) W/O C/L COLLEGE VISTA AVE	G	3397
BASELINE (2005)		RDBM TAG IN N CB GRAND AVE 13M(43FT) N/O C/L & 442M(0.3MI) W/O C/L COLLEGE VISTA AVE	G	3398
BASELINE (2005)		RDBM TAG IN S CB GRAND AVE 13M(42.7FT) S/O C/L & 442M(0.3MI) W/O C/L COLLEGE VISTA (39FT W/O PP #1683677E)	G	3399
COVINA (2005)		RDBM TAG IN S CB TEMPLE AVE 13.5M(44FT) S/O C/L & 6M(19.7FT) E/O C/L ENT TO MT SAC STADIUM 1.3K(0.8MI) E/O GRAND AVE	G	3436
BASELINE (2005)	101.640	CS MON 125MM(0.4FT) UP 2.5M(8.2FT) E/O E CF @ NW COR FIRE STATION 15M(49FT) E/O C/L PECK RD & 61M(200FT) N/O C/L CHERRYLEE DR MKD (NW COR LOT 5)	G	3616
BASELINE (2005)		FC BM MON IN SE RET 1M(3.3FT) S/O CF @ W END OF BRIDGE 19M(62FT) E/O C/L MYRTLE AVE & 10M(33FT) S/O C/L LONGDEN AVE MKD (BM 067-00565 1965)	G	3619
BASELINE (2005)		RDBM TAG IN S CB 300MM(1FT) E/O BCR @ SE COR AZUSA AVE & SALAIS ST	G	3624
BASELINE (2005)		L&BN IN E CB 300MM(1FT) N/O BCR @ NE COR RENAULT ST & AZUSA AVE (SERV RD)	G	3626
BASELINE (2005)		L&T IN E CB 300MM(1FT) S/O BCR @ SE COR GEMINI ST & AZUSA AVE (SERV RD)	G	3627
BASELINE (2005)		RDBM TAG IN CB 300MM(1FT) S/O BCR @ SE COR AZUSA AVE & AMAR RD 24.5M(80FT) S/O & 13.5M(44FT) E/O C/L INT	G	3634
BASELINE (2005)		RDBM TAG IN S CB 1.5M(5FT) E/O BCR @ SE COR INDIAN SUMMER AVE & FRANCISQUITO AVE	G	3636
BASELINE (2005)		RDBM TAG IN W CB 1M(3.3FT) S/O BCR @ SW COR INDIAN SUMMER AVE & FRANCISQUITO AVE	G	3637

QUAD YEAR	ELE FOOT	DESCRIPTION METER	BM N	UMBER
BASELINE (2005)		CSBM MON FL 300MM(1FT) N/O N CF FRANCISQUITO AVE 9.5M(31FT) N/O C/L & 13.5M(44FT) E/O C/L ORANGE AVE MKD (BM 37-12B 1963 RE 5869)	G	3639
BASELINE (2005)		CSBM MON FL 300MM(1FT) N/O N CF FRANCISQUITO AVE 10M(33FT) N/O C/L & 12M(39FT) W/O/ C/L WILLOW AVE MKD (BM 37-13B 1963 RE 5869)	G	3640
BASELINE (2005)		CSBM MON IN NELY ABUT OF BRIDGE OVER WALNUT CRK 12M(39.4FT) N/O CF FRANCISQUITO AVE 10M(33FT) N/O C/L & 117M(383FT) E/O C/L DALEWOOD AVE MKD (BM 37-15A 1963)	G	3642
BASELINE (2005)		RDBM TAG IN N CB FRANCISQUITO AVE 1.5M(5FT) E/O BCR 15M(49FT) N/O C/L & 17M(56FT) W/O C/L DALEWOOD AVE	G	3643
BASELINE (2005)		RAMSET IN N CB FRANCISQUITO AVE 2M(6.5FT) W/O BCR 9M(30FT) N/O C/L & 19M(62FT) W/O C/L PADDY LN	G	3644
BASELINE (2005)		PK IN S CB GARVEY AVE 5.5M(18FT) S/O C/L & 15M(49FT) W/O C/L PROD FAIRGROVE ST	G	3645
BASELINE (2005)		RDBM TAG IN N CB 1.5M(5FT) W/O BCR @ NW COR GARVEY AVE & FAIRGROVE ST	G	3646
BASELINE (2005)		L&BR IN S CB GARVEY AVE 4.5M(15FT) S/O C/L & 19M(62FT) E/O C/L PROD WESTCOTT AVE	G	3647
BASELINE (2005)	300.638 91.635	RDBM TAG IN S END C. B. @ NE COR SYRACUSE AVE & GARVEY AVE	G	3648
BASELINE (2005)		RDBM TAG IN W CB SYRACUSE AVE 1.5M(5FT) S/O C. B. 6M(20FT) W/C C/L & 23M(75FT) N/O C/L PROD GARVEY AVE	G	3649
BASELINE (2005)		RDBM TAG IN S CB EXLINE ST 6M(20FT) S/O C/L & 9.5 M(31.2FT) E/O C/L PROD GILMAN RD	_ G	3653
BASELINE (2005)		RDBM TAG IN W CB 1M(3.3FT) N/O BCR @ NW COR GILMAN RD & EXLINE ST	G	3654
BASELINE (2005)	321.141 97.884	RDBM TAG IN E CB 1M(3.3FT) N/O BCR @ NE COR PECK RD & EMERY ST	G	3667
BASELINE (2005)		RDBM TAG IN S CB POMONA BLVD $6.5M(21FT)$ E/O END CB $5M(16.4FT)$ S/O C/L & $165M(0.1MI)$ E/O C/L ROSELAWN ST	G	3668
COVINA (2005)		L&T IN E CB VIA VERDE $13M(43FT)$ E/O C/L ON C/L PROD COVINA HILLS RD MKD (BM)	S G	3676
COVINA (2005)		L&T IN W END C B 15M W/O BCR @ NW COR COVINA HILLS RD & VIA VERDE 37M W & 6M N/O C/L INT MKD (BM)	G	3677
COVINA (2005)		RDBM TAG IN CTR CONC HDWL 6M(20FT) W/O C/L HOLT AVE & 53M(174FT) S/O C/L COVINA HILLS RD	G	3678
COVINA (2005)		RDBM TAG IN S CB COVINA HILLS RD 1M(3.3FT) W/O BCR 8.5M(28FT) S/O C/L & 17M(56FT) W/O C/L RANCHO EL FUERTE DR	G	3680
COVINA (2005)		FC BM MON IN E ABUT @ SE COR OF BRIDGE OVER WALNUT CREEK 7.5M(25FT) N/O C/L COVINA HILLS RD MKD (BM 093-00500 1965)	G	3681

QUAD YEAR	ELE ¹ FOOT/	DESCRIPTION METER	BM N	UMBER
BASELINE (2005)		RDBM TAG IN W CB 1.5M(5FT) S/O BCR @ SW COR GRAND AVE & PUENTE ST	G	3684
BASELINE (2005)		RDBM TAG N CB @ C. B. 3M(9.8FT) E/O BCR @ NE COR GRAND AVE & PUENTE ST	G	3685
BASELINE (2005)		CSBM MON IN WELL 200MM(0.7FT) DN 3.5M(11.5FT) E/O BCR 3.5M(11.5FT) N/O CF @ NE COR BADILLO ST & BARRANCA AVE MKD (BM 17-7B 1960 RE 5869)	G	3686
BASELINE (2005)		RDBM IN WELL 250MM(0.8FT) DN @ C/L INT CITRUS AVE & ARROW HWY MKD (LA CO RD DEPT 1957)	G	3690
BASELINE (2005)		L&SPK IN W CB CITRUS AVE 9M(29.5FT) W/O C/L & 3M(9.8FT) S/O C/L NEARFIELD ST MKD (SD 354)	G	3692
BASELINE (2005)		L&SPK IN E CB 4.5M(14.8FT) S/O BCR @ SE COR CITRUS AVE & BASELINE RD	G	3693
BASELINE (2005)		CAL TRANS BR MON IN N CB 32M(105FT) E/O BCR @ NE COR CITRUS AVE & BASELINE RD MKD (56-43 RESET)	G	3694
BASELINE (2005)		L&T IN W CB @ SW COR CITRUS AVE & MAUNALOA AVE 10.5M(34.4FT S/O & 9M(29.5FT) W/O C/L INT) G	3695
BASELINE (2005)		FC BM MON IN SE COR ABUT OF BRIDGE OVER LITTLE DALTON WASH $10.5 \text{M}(34 \text{FT})$ E/O C/L CITRUS AVE & $183 \text{M}(600 \text{FT})$ S/O FOOTHILL BLVD (TO THE W) MKD (BM $084-02700$ $1964)$	H G	3696
BASELINE (2005)		RDBM TAG IN N CB 1.5M(5FT) W/O BCR @ NW COR VALLEY BLVD & GIANO AVE	G	3727
BASELINE (2005)		CITY INDUSTRY MON IN N CB VALLEY BLVD 600MM(2FT) W/O BCR 13M(43FT) N/O C/L & 22M(72FT) W/O C/L CASTLEHILL DR MKD (V 40)	G	3732
BASELINE (2005)		RDBM TAG IN WLY CB LEMON AVE 1.5M(5FT) S/O BCR 13M(43FT) W/O C/L & 24M(79FT) N/O C/L VALLEY BLVD	G	3733
BASELINE (2005)		RDBM TAG IN NWLY COR CONC BASE RR SIGNAL 27M(88FT) S/O C/L VALLEY BLVD & 7.5 M(25FT) E/O C/L PROD MORNINGSIDE DR (2M(6.5FT) S/O S RAIL TRKS)	G	3736
BASELINE (2005)		RDBM TAG IN WLY CB POMONA BLVD 10M(33FT) W/O C/L & 24M(79FT) N/O C/L ENTERPRISE PL (@ S END DRWY)	G	3743
BASELINE (2005)		RDBM TAG IN SLY CB POMONA BLVD 10M(33FT) S/O C/L & 53.5M(174FT) W/O C/L PIONEER BLVD @ BLDG #2660	G	3747
BASELINE (2005)		RDBM TAG IN NW COR CONC GAS VAULT 18M(59FT) N/O N RAIL SPRF TRACK 35M(115FT) N/O N CB POMONA BLVD & 9M(30FT) W/O C/L RIDGEWAY ST	≀ G	3749
BASELINE (2005)		L&BR IN CB RET 2M(6.5FT) E/O BCR @ SW COR GARVEY AVE & MEEKER AVE	G	4052
BASELINE (2005)		CSBM MON IN W END C. B. 1M(3.3FT) E/O BCR 13.5M(44FT) N/O C/L GARVEY AVE & 30M(98FT) E/O C/L VALLEY BLVD MKD (BM 12-5A 1971 RE 7078)	G	4053

QUAD YEAR	ELE\ FOOT/		VI N	UMBER
BASELINE (2005)		CSBM IN S END C. B. 2.5M(8.2FT) N/O BCR IN RET @ SW COR GALE AVE & TURNBULL CYN RD 18M(59FT) S/O & 10.5M(34FT) W/O C/L INT MKD (42-5C 1971)	G	4068
BASELINE (2005)		CSBM MON IN WELL 300MM(1FT) S/O CF BESS AVE 8M(26FT) S/O C/L & 13M(43FT) E/O C/L SYRACUSE AVE MKD (BM 37-19C 1971)	G	4077
BASELINE (2005)		L&T IN W CB SYRACUSE AVE 600MM(2FT) S/O BCR 6M(20FT) W/O C/L & 14M(46FT) S/O C/L BESS AVE	G	4078
BASELINE (2005)		CSBM MON IN WELL 300MM(1FT) N/O CF GARVEY AVE 6M(20FT) N/O C/L & 4.5M(15FT) W/O WLY MOST DRWY TO BLDG #12953 MKD (BM 37-18A 1971)	G	4079
BASELINE (2005)		FC MON IN NWLY ABUT BRIDGE OVER WALNUT CREEK 2M(6.5FT) N/O CF FRANCISQUITO AVE 10M(33FT) N/O C/L & 82M(269FT) E/O C/L DALEWOOD AVE MKD (BM 080-00020 1964)	G	4081
BASELINE (2005)		CSBM MON IN WELL 300MM(1FT) W/O W CF SUNSET AVE 13M(43FT) W/O C/L & 18.5M(61FT) S/O C/L FRANCISQUITO AVE MKD (BM 37-11B 1971 RE 7078)	G	4082
BASELINE (2005)		L&SPK IN S CB FRANCISQUITO AVE 2M(6.5FT) E/O BCR 10M(33FT) S/O C/L & 15.5M(51FT) E/O C/L CALIFORNIA AVE	G	4083
BASELINE (2005)		SPK IN S CB 2M(6.5FT) W/O BCR @ SW COR FRANCISQUITO AVE & MULLENDER AVE MKD (AZ 26)	G	4084
BASELINE (2005)		CSBM MON IN W END C. B. 1M(3.3FT) E/O BCR @ NE COR MAPLEGROVE ST & PASS & COVINA RD MKD (BM 37-5A 1971 RE 7078)	G	4085
BASELINE (2005)		CSBM MON IN S END C. B. 1.5M(5FT) N/O BCR @ NW COR LARK ELLEN AVE & AMAR RD MKD (BM 37-4B 1971 RE 7078)	G	4086
BASELINE (2005)		RAMSET NR CTR CB RET @ NE COR LARK ELLEN AVE & AMAR RD 17M(56FT) N/O & 11M(36FT) E/O C/L INT	G	4087
BASELINE (2005)		CSBM MON IN W END C. B. 10.5M(34.4FT) W/O BCR @ NW COR AMAR RD & AZUSA AVE MKD (BM 37-3A 1971 RE 7078)	G	4088
BASELINE (2005)		CITY INDUSTRY MON IN S END CONC HDWL 21M(69FT) S/O C/L VALLEY BL & 6M(20FT) W/O & OPP C/L ELY MOST DRWY TO BLDG #18711 E END	G	4093
BASELINE (2005)		FC BM MON IN NLY CHANNEL WALL 1.5M(5FT) E/O NE COR BRIDGE 34M(111FT) S/O C/L VALLEY BLVD & 19M(62FT) E/O C/L BREA CYN RD MKD (BM 103-00005)	G	4094
BASELINE (2005)		L&T IN S CB VALLEY BLVD 13M(43FT) S/O C/L & 16M(52FT) E/O C/L DRWY ENT TO BLDG #22064 (W END BLDG)	G	4096
BASELINE (2005)		L&T IN S CB C/L MEDIAN 2M(6.5FT) S/O C/L VALLEY BLVD & 15.5M(51FT) E/O C/L DRWY TO BLDG #22064 (W END BLDG)	G	4097
BASELINE (2005)		RDBM TAG IN E CB VALLEY BLVD N END C. B. 13M(43FT) E/O C/L & 19M(62FT) N/O N DRWY TO BLDG #4200	G	4098

QUAD YEAR	ELE FOOT/	V DESCRIPTION B METER	ΜN	UMBER
BASELINE (2005)		L&T IN E CB VALLEY BLVD 13M(43FT) E/O C/L & 6M(20FT) S/O C/L BRIDGE OVER SAN JOSE CREEK (ON S ABUT)	G	4100
BASELINE (2005)		L&T IN W CB VALLEY BLVD 13M(43FT) W/O C/L & 6M(20FT) S/O C/L BRIDGE OVER SAN JOSE CREEK (ON N ABUT)	G	4101
BASELINE (2005)		L&T IN W CB VALLEY BLVD 1M(3.3FT) S/O S END C. B. 13M(43FT) W/O C/L & 7.5M(24.6FT) N/O C/L DRWY TO BLDG #3745	G	4102
BASELINE (2005)		RDBM TAG IN E CB POMONA BLVD 600MM(2FT) N/O BCR 10M(33FT) E/O C/L & 10M(33FT) N/O C/L DRWY TO BLDG #2882 (180FT N/O C/L 57 FRWY)	G	4106
BASELINE (2005)	315.189 96.070	L&BN IN W CB 600MM(2FT) N/O BCR @ SW COR LAMBERT AVE & PECK RD	G	4160
BASELINE (2005)		RDBM TAG IN S CB 300MM(1FT) W/O BCR @ SW COR PECK RD & LOWER AZUSA RD	G	4161
BASELINE (2005)		CSBM MON IN S END C. B. 13M(43FT) N/O BCR @ NE COR PECK RD & LOWER AZUSA RD MKD (BM 15-4D 1971 RE 7078)	G	4162
BASELINE (2005)	434.477 132.429	L&T IN CB RET 5M(16FT) N/O BCR @ SW COR MYRTLE AVE & DUARTE RD	G	4163
BASELINE (2005)		FC BM MON IN SE COR BRIDGE 1M(3.3FT) S/O CF 13.7M(44FT) S/O C/L HUNTINGTON DR & 126M(0.1MI) W/O C/L MOUNTAIN AVE MKD (BM 067-02350 1965)	G	4165
BASELINE (2005)		RDBM TAG IN SW COR OF CONC WALL AROUND CITRUS COLLEGE SIGN 13.5M(44.3FT) N/O & 15.5M(51FT) E/O C/L INT CITRUS AVE & FOOTHILL BLVD (FROM THE WEST)	G	4169
BASELINE (2005)		RDBM TAG IN NW COR OF CONC WALL AROUND CONC PILLAR 15M(49FT) S/O & 15.5M(51FT) E/O C/L INT CITRUS AVE & FOOTHILL BLVD (FR THE WEST)	G	4170
BASELINE (2005)		RDBM TAG IN C. B. 5.5M(18FT) E/O BCR @ NE COR BADILLO ST & BARRANCA AVE	G	4176
BASELINE (2005)		CSBM MON IN S END HDWL CULV 21.5M(70.5FT) W/O & 49M(161FT) N/O C/L INT GRAND AVE & HOLT AVE MKD (BM 17-23 1963)	G	4177
BASELINE (2005)		CSBM MON IN N END C. B. 14.5M(47.6FT) W/O C/L GRAND AVE & 58.5M(192FT) S/O C/L PROD CAMERON AVE (FR EAST SLY) MKD (BM 17-26A 1971 RE 7078)	G	4179
BASELINE (2005)		CITY OF COVINA MON IN E CB 11.5M(37.7FT) N/O BCR @ NE COR AMAR RD & LARK ELLEN AVE MKD (BM NO 100)	G	4426
COVINA (2005)		RDBM TAG IN TOP CONC WALL @ SW COR BRIDGE OVER 605 FWY 15.5M(51FT) S/O C/L ARROW HWY	G	4441
COVINA (2005)		DIV OF HWYS BR CAP MON FL IN WALK @ NW COR BRIDGE OVER 605 FWY 15M(49FT) N/O C/L ARROW HWY	G	4442
COVINA (2005)		RDBM TAG IN C. B. 1.5M(5FT) E/O BCR @ NE COR ARROW HWY & IRWINDALE AVE	G	4443

QUAD YEAR	ELEV FOOT/ME		BM N	UMBER
COVINA (2005)	519.766 RI 158.425 AZ	DBM TAG IN W CB 300MM(1FT) N/O BCR @ NW COR ARROW HWY & ZUSA AVE	G	4444
COVINA (2005)	159.160 A	SBM MON IN WELL 600MM(2FT) W/O B/W @ SE COR ARROW HWY & ZUSA AVE 21.5M(70.5FT) S/O & 15M(49FT) E/O C/L INT MKD GEOLOGICAL SURVEY M-12 BM NO 2)	G	4445
COVINA (2005)	180.841 N	IV HWYS MON IN SE COR OF BRIDGE OVER RR TRACKS 1.5M(5FT) I/O S END 13M(43FT) E/O C/L IRWINDALE AVE MKD (BM 405 E) 07M(350FT) S/O (210 FWY)	G	4447
COVINA (2005)		SBM MON IN C. B. 13.5M(44.3FT) N/O BCR @ NE COR 1ST ST & RWINDALE AVE MKD (BM 11-22A 1974 RE 7078)	G	4448
COVINA (2005)		SITY OF AZUSA BM MON IN W CB 600MM(2FT) S/O BCR @ SW COR ST ST & IRWINDALE AVE MKD (BM 74-4)	G	4449
COVINA (2005)		SITY OF AZUSA MON IN W CB 1M(3.3FT) N/O BCR @ NW COR SLADSTONE ST & IRWINDALE AVE MKD (74-2)	G	4451
COVINA (2005)		EITY OF WEST COVINA BR DISC IN W CB SUNSET AVE 12M(39FT) W/C E/L & 2M(6.6FT) S/O C/L PROD WORKMAN AVE MKD (BM NO 18)) G	4452
COVINA (2005)	394.196 L8 120.151 A	&BR IN E CB 8M(26FT) S/O BCR @ SE COR WORKMAN AVE & SUNSE ⁻ VE	ΓG	4453
COVINA (2005)		DBM TAG IN W CB 300MM(1FT) N/O BCR @ NW COR BALDWIN PARK LVD & RAMONA BLVD	G	4460
COVINA (2005)		&BN IN E CB 13M(42.7FT) S/O BCR LIVE OAK AVE & BALDWIN PARK LVD 12M(39.4FT) E/O & 35.5M(116FT) S/O C/L INT	G	4477
BASELINE (2005)		DBM TAG IN N CB 600MM(2FT) E/O BCR @ NE COR HUNTINGTON DR BUENA VISTA ST	G	4482
BASELINE (2005)		SBM MON FL 300MM(1FT) S/O CF 1M(3.3FT) E/O BCR @ SE COR IUNTINGTON DR & MT OLIVE DR MKD (BM 11-18C 1977)	G	4552
BASELINE (2005)		PW BM TAG IN E CB 300MM(1FT) S/O BCR @ NE COR PECK RD & GARVEY AVE	G	4582
BASELINE (2005)		PW BM TAG IN N CB 600MM(2FT) W/O BCR @ NE COR PECK RD & ORREST GROVE ST	G	4583
BASELINE (2005)	312.195 Di 95.157 B/	PW BM TAG IN E CB 600MM(2FT) N/O BCR @ NE COR PECK RD & AYSE ST	G	4584
BASELINE (2005)		PW BM TAG IN E CB 1M(3.3FT) S/O BCR @ SE COR RAMONA BLVD & YRACUSE AVE	G	4593
BASELINE (2005)		&BR IN CB RET 3.5M(11.5FT) W/O BCR @ NE COR GARVEY AVE & VESCOTT AVE	G	4594
BASELINE (2005)		PW BM TAG IN W CB GARVEY AVE 300MM(1FT) N/O BCR 6M(20FT) V/O C/L & 13.5M(44FT) S/O C/L WACO ST	G	4595
BASELINE (2005)		PW BM TAG IN N CB FRANCISQUITO AVE 300MM(1FT) W/O BCR M(30FT) N/O C/L & 23M(75FT) E/O C/L PUENTE AVE	G	4596

QUAD YEAR	ELE FOOT	DESCRIPTION WETER	3M N	UMBER
BASELINE (2005)		RCE TAG #5828 IN N CB 300MM(1FT) E/O BCR @ NE COR VALLEY BLVE & SENTOUS AVE 20M(65FT) E/O & 14.5M(48FT) N/O C/L INT) G	4637
BASELINE (2005)		USC&GS BR DISC IN W CB POMONA BLVD S END C B 10M(33FT) W/O C/L & 56M(184FT) N/O C/L (57) FRWY MKD (G 1329 1978)	G	4641
BASELINE (2005)	758.002 231.040	L&T IN E CB POMONA BLVD 10M(33FT) E/O C/L ON C/L PROD PIONEER PL	G	4642
BASELINE (2005)		DPW BM TAG IN E CB GRAND AVE 2.5M(8.2FT) S/O BCR 14M(46FT) E/O C/L & 23.5M(77FT) S/O C/L SNOW CREEK DR	G	4644
BASELINE (2005)		DPW BM TAG IN E CB GRAND AVE 3M(10FT) N/O BCR 14M(46FT) E/O C/L & 23.5M(77FT) N/O C/L SNOW CREEK DR (N END C. B.)	G	4645
BASELINE (2005)		L&BR IN W CB 300MM(1FT) S/O BCR @ NW COR GRAND AVE & CORTEZ ST	G	4646
BASELINE (2005)	567.654 173.021	L&T IN N CB 300MM(1FT) W/O BCR @ NW COR CITRUS AVE & COVINA BLVD	G	4648
BASELINE (2005)	571.634 174.235	L&BN IN W CB 600MM(2FT) S/O BCR @ SW COR CITRUS AVE & TUDOF ST	G	4649
COVINA (2005)		L&BR IN W CB OAK CYN RD ON C/L PROD COVINA HILLS RD (FROM THE E) @ HSE #1040	G	4651
COVINA (2005)		L&BR IN N CB 4M(13FT) E/O BCR @ NE COR COVINA HILLS RD & LA CARLOTA RD	G	4653
BASELINE (2005)	609.699 185.837	DPW BM TAG IN C. B. @ BCR NW COR FOOTHILL BLVD & ROCKVALE AVE	G	4709
BASELINE (2005)		DPW BM TAG IN N CB 2M(6.5FT) W/O BCR @ NW COR FOOTHILL BLVD & VERNON AVE	G	4712
BASELINE (2005)		DPW BM TAG IN S CB MOUNTAINEER RD 3M(10FT) E/O BCR 13M(43FT) S/O C/L & 25M(82FT) E/O C/L GRAND AVE (W END C. B.)	G	4715
BASELINE (2005)		DPW BM TAG IN N CB STONEYBROOK DR @ BCR E END C. B. 10M(33FT) N/O C/L & 24M(79FT) W/O C/L GRAND AVE	G	4716
BASELINE (2005)		DPW BM TAG IN S CB STONEYBROOK DR 1.5M(5FT) W/O BCR 10M(33FT) S/O C/L & 24M(79FT) W/O C/L GRAND AVE (E END C. B.)	G	4717
BASELINE (2005)		DPW BM TAG IN N CB LA PUENTE RD 1.5M(5FT) W/O BCR 10M(33FT) N/O C/L & 23.5M(77FT) W/O C/L GRAND AVE (@ E END C. B.)	G	4718
BASELINE (2005)		DPW BM TAG IN S CB LA PUENTE RD 1.5M(5FT) W/O BCR 10M(32.8FT) S/O C/L & 23.5M(77FT) W/O C/L GRAND AVE (E END C B)	G	4719
BASELINE (2005)		DPW BM TAG N CB FRANCISQUITO AVE NR W END C. B. 4M(13FT) E/O BCR 6M(20FT) N/O C/L & 25M(82FT) E/O C/L HACIENDA BLVD	G	4778
COVINA (2005)		DPW BM TAG IN E CB @ N END C. B. @ NE COR SUNSET AVE & MERCED AVE	G	4779
COVINA (2005)		DPW BM TAG W CB SUNSET AVE 300MM(1FT) S/O BCR @ SW COR CAMERON AVE	G	4780

QUAD YEAR	ELEV FOOT/		BM N	UMBER
COVINA (2005)		DPW BM TAG IN W CB SUNSET AVE 300MM(1FT) N/O BCR @ NW COR CAMERON AVE	G	4781
COVINA (2005)		DPW BM TAG IN W CB 300MM(1FT) N/O BCR @ NW COR IRWINDALE AVE & SAN BERNARDINO RD	G	4782
COVINA (2005)		FC MON IN SE COR BRIDGE 2M(6.6FT) E/O CF 14M(46FT) E/O C/L IRWINDALE AVE & 104M(341FT) N/O C/L CYPRESS ST MKD (BM 080-02610 1964)	G	4783
COVINA (2005)		CSBM MON IN W END C. B. 17.5M(57FT) E/O BCR @ SE COR IRWINDALE AVE & ARROW HWY MKD (BM 16-1A 1971 RE 7078)	G	4784
BASELINE (2005)		DPW BM TAG IN S CB 2M(6.5FT) W/O BCR @ SW COR GARVEY AVE & MOUNTAIN VIEW RD	G	4824
BASELINE (2005)		DPW BM TAG IN E CB 1M(3.3FT) N/O BCR @ NE COR VALLEY BLVD & AZUSA WAY	G	4859
BASELINE (2005)		DPW BM TAG IN E CB (SERV RD) 5M(16.4FT) N/O BCR @ NE COR AZUSA AVE & SALAIS ST	G	4860
BASELINE (2005)	437.028 133.207	DPW BM TAG IN E CB @ BCR @ NE COR RENAULT ST & AZUSA AVE	G	4861
BASELINE (2005)		DPW BM TAG IN S CB 1M(3.3FT) E/O BCR @ SE COR GLENLOCK LN & AZUSA AVE	G	4862
BASELINE (2005)		DPW BM TAG IN N CB 1M(3.3FT) E/O BCR @ NE COR GLENLOCK LN & AZUSA AVE	G	4863
BASELINE (2005)		DPW TAG IN WALK @ RET 2.5M(8.2FT) W/O CF 5.5M(18FT) S/O BCR NW COR AZUSA AVE & TEMPLE AVE 17.5M(57FT) N/O & 17M(56FT) W/O C/L INT		4864
BASELINE (2005)		RD HD SPK IN E CB BRENTWOOD DR 1.5M(5FT) N/O BCR 6M(20FT) E/O C/L & 23.5M(77FT) N/O C/L AMAR RD	G	4866
BASELINE (2005)		L&BR IN W CB LARK ELLEN AVE 130MM(0.4FT) S/O BCR 9M(30FT) W/O C/L & 16.5M(54FT) S/O C/L PASS & COVINA RD	G	4867
BASELINE (2005)		DPW BM TAG IN S CB 1M(3.3FT) W/O BCR @ SW COR LARK ELLEN AVE & PASS & COVINA RD	G	4868
BASELINE (2005)		DPW BM TAG IN CB RET 6.5M(21.3FT) E/O BCR @ SW COR VALINDA AVE & FRANCISQUITO AVE	G	4869
BASELINE (2005)		DPW TAG IN N CB FRANCISQUITO AVE 6M(20FT) N/O C/L & 2.5M(8.2FT) W/O C/L PROD MULENDAR AVE	G	4870
BASELINE (2005)		L&T IN S CB 6.5M(21.3FT) E/O BCR @ SE COR FRANCISQUITO AVE & HACIENDA BLVD	G	4871
BASELINE (2005)		DPW BM TAG IN S CB FRANCISQUITO AVE 11.5M(37.7) W/O BCR 9M(30FT) S/O C/L & 27.5M(90FT) W/O C/L WILLOW AVE	G	4873
BASELINE (2005)		BUTTON BR DISC IN CB RET 2.5M(8.2FT) E/O BCR @ SW COR GILMAN RD & KERRWOOD ST MKD (2005 02 21 90B)	G	4876

QUAD YEAR	ELE FOOT <i>i</i>	V METER	DESCRIPTION		BM N	UMBER
BASELINE (2005)		DPW BM TAG IN S C DEANA ST	B 1M(3.3FT) W/O BCR @	SW COR GILMAN RD &	G	4877
BASELINE (2005)		L&BR IN W CB 3.5M(RD (N END C. B.)	11.5FT) N/O BCR @ NW 0	OR GILMAN RD & FERRI	S G	4878
BASELINE (2005)		L&BR IN S CB STEW. S/O C/L & 25.5M(84F	ART ST E END C. B. 600M T) W/O C/L PECK RD	1M(2FT) W/O BCR 4.5M	G	4897
BASELINE (2005)	298.528 90.992		M(1FT) E/O BCR @ NW CO	OR PECK RD & ROMONA	G	4898
BASELINE (2005)	332.201 101.255	•	FT) E/O BCR @ SE COR	PECK RD & CHERRY LEE	G	4899
BASELINE (2005)		DPW BM TAG IN E C HONDO PKWY	B 1M(3.3FT) S/O BCR @ \$	SE COR PECK RD & RIO	G	4900
BASELINE (2005)		DPW BM TAG IN E C CLARK ST	B 1M(3.3FT) S/O BCR @ \$	SE COR PECK RD &	G	4901
BASELINE (2005)		DPW BM TAG IN E C ANDRE ST	B 1M(3.3FT) S/O BCR @ \$	SE COR PECK RD &	G	4903
BASELINE (2005)		DPW BM TAG IN E C KRUSE AVE	B 1M(3.3FT) S/O BCR @ 5	SE COR MYRTLE AVE &	G	4904
BASELINE (2005)		L&BR IN W END C. B & HURLEY ST	s. 150MM(0.5FT) E/O BCR	@ NE COR VALLEY BLVD) G	4906
BASELINE (2005)		L&BR IN N CB 1.5M(5 ALDERTON AVE	FT) W/O BCR @ NW COP	R VALLEY BLVD &	G	4907
BASELINE (2005)	400.718 122.139		M(2FT) E/O BCR @ NE CO	R VALLEY BLVD & GIANC) G	4908
BASELINE (2005)		L&BR IN CTR OF C. E LA SEDA RD	B. 7M(23FT) N/O BCR @ N	IW COR VALLEY BLVD &	G	4909
BASELINE (2005)			.EY BLVD 2M(6.5FT) E/O E IORGANFIELD AVE (NR C	,	G	4910
BASELINE (2005)			B CAMINO DE THEODOR 30.5M(100FT) N/O C/L VAL		₹ G	4911
BASELINE (2005)			B VALLEY BLVD 5M(16.4F E/O C/L LEMON AVE @ (G	4912
BASELINE (2005)		L&BR IN E CB PASE(C/L & 24M(79FT) N/O	O TESORO 300MM(1FT) N C/L VALLEY BLVD	I/O BCR 7.5M(24.6FT) E/C	G	4913
BASELINE (2005)			B VALLEY BLVD 300MM(1 FT) W/O C/L MORNINGSI		G	4916
BASELINE (2005)			EY BLVD 300MM(1FT) N/C . SOMERSET DR (NR S EI		. G	4917

QUAD YEAR	ELE FOOT	DESCRIPTION B /METER	ΜN	UMBER
BASELINE (2005)		DPW BM TAG IN N CB VALLEY BLVD 13M(43FT) N/O C/L & 11.5M(38FT) E/O C/L PROD BENTON RD (NR W END C. B.)	G	4918
BASELINE (2005)		NGS MON IN W CB VALLEY BLVD @ SWLY COR BRIDGE OVER SAN JOSE CREEK 13M(43FT) W/O C/L & 6M(20FT) S/O C/L BRIDGE MKD (H 1329 1978)	G	4920
BASELINE (2005)		DPW BM TAG IN W CB POMONA BLVD 24M(78.7FT) N/O BCR 10M(33FT) W/O C/L & 41M(135FT) N/O C/L TEMPLE AVE (NR S END C. B.)	G	4921
BASELINE (2005)		DPW BM TAG IN E CB POMONA BLVD @ S END C B 9.5M(31FT) E/O C/L & 18.5M(61FT) N/O C/L VOYAGE ST	G	4922
COVINA (2005)		50MM(2IN) BR DISC IN W CB 3.5M(11.5FT) N/O BCR @ NW COR VALLEY BLVD & TEMPLE AVE MKD (OCF 105 1994)	G	4923
COVINA (2005)		DPW BM TAG IN E CB 1M(3.3FT) N/O BCR @ NE COR TEMPLE AVE & SOUTH CAMPUS DR (NR S END C. B.)	G	4924
COVINA (2005)		L&BR IN N CB 2.5M(8.2FT) E/O BCR @ NE COR TEMPLE AVE & UNIVERSITY DR	G	4925
COVINA (2005)		MWD BR DISC IN S CB TEMPLE AVE 13.5M(44FT) S/O C/L & 441M(0.3MI) W/O C/L UNIVERSITY DR NEAR ANGLE PT IN FENCE MKD (BM 12B) 300M(0.2MI) E/O CATTLE UNDERPASS	G	4926
COVINA (2005)		MWD BR DISC IN S CB TEMPLE AVE 13.5M(44FT) S/O C/L ON CREST OF HILL @ C/L CONC CATTLE UNDERPASS 763M(05MI) W/O C/L UNIVERSITY DR	G	4927
COVINA (2005)		DPW BM TAG IN N CB 1M(3.3FT) W/O BCR @ NW COR TEMPLE AVE & BONITA DR	G	4928
COVINA (2005)		DPW BM TAG IN S CB 1M(3.3FT) E/O E END C. B. 92M(302FT) E/O C/L MT SAC WAY & 13.5M(44FT) S/O C/L TEMPLE AVE	G	4929
BASELINE (2005)		RCE TAG #13095 IN E CB GRAND AVE 13M(43FT) E/O C/L & 16M(52FT) N/O C/L SAN JOSE HILLS RD (@ N END C. B.)	G	4930
BASELINE (2005)		DPW TAG IN E CB GRAND AVE 13M(42.7FT) E/O C/L & 3.5M(11.5FT) N/O C/L PROD HILLSIDE DR	G	4931
BASELINE (2005)		PK NAIL IN E CB @ BCR SE COR GRAND AVE & FAIRWAY LN 10M(32.8FT) S/O & 13M(42.7FT) E/O C/L INT	G	4932
BASELINE (2005)		DPW BM TAG IN N CB 2.5M(8.2FT) E/O BCR @ NE COR FIRST ST & BADILLO ST	G	4933
BASELINE (2005)		DPW BM TAG IN W CB 1M(3.3FT) S/O BCR @ SW COR CITRUS AVE & BADILLO ST	G	4934
BASELINE (2005)		DPW BM TAG IN S CB 1M(3.3FT) E/O BCR @ SE COR SAN BERNARDINO RD & CITRUS AVE	G	4935
BASELINE (2005)		NGS BR DISC MON IN S CB 1.5M(5FT) E/O BCR @ SE COR CITRUS AVE & CYPRESS ST MKD (A-2 F.M.K. 1974)	G	4936
BASELINE (2005)		USGS MON IN CB RET 3M(9.8FT) W/O BCR @ SE COR CITRUS AVE & COVINA BLVD MKD (A 3 F 1 1974 RESET 1977)	G	4937

QUAD YEAR	ELE\ FOOT/	DESCRIPTION B METER	ΜN	UMBER
BASELINE (2005)		CE TAG IN E CB @ SE COR OF BRIDGE OVER BIG DALTON WASH 9M(29.5FT) E/O C/L CITRUS AVE & 420M(0.3MI) N/O ARROW HWY	G	4938
BASELINE (2005)		L&BR IN S CB E END C. B. 23M(75.5FT) E/O BCR @ SE COR CITRUS AVE & GLADSTONE ST	G	4939
BASELINE (2005)		L&BR IN N CB 200MM(0.7FT) E/O BCR @ NE COR FOOTHILL BL & PASADENA AVE (NR C. B.)	G	4941
BASELINE (2005)		L&BR IN N CB @ BCR @ NW COR FOOTHILL BLVD & PASADENA AVE (NR E END C. B.)	G	4942
BASELINE (2005)		DPW BM TAG IN S CB 1M(3.3FT) W/O BCR @ SW COR ORANGE AVE & FOOTHILL BLVD	G	4943
BASELINE (2005)		DPW BM TAG IN N CB FOOTHILL BLVD 13M(43FT) N/O C/L @ W END OF ELY DRWY TO BLDG #1335 (0.15MI W/O C/L TODD AVE)	G	4944
BASELINE (2005)		CSBM MON @ SE COR BRIDGE OVER SAN GABRIEL RIVER 400MM(1.3FT) S/O CF HUNTINGTON DR 6.7M(22FT) S/O C/L & 74M(243FT) E/O C/L PROD ENCANTO PKWY MKD (BM 11-19D 1977)	G	4945
BASELINE (2005)		DPW BM TAG W CB 1M(3.3FT) S/O BCR @ SW COR HUNTINGTON DR & BRYCEDALE AVE	G	4946
BASELINE (2005)		DPW BM TAG S CB 1M(3.3FT) W/O BCR @ SW COR HUNTINGTON DR & BRADBURY AVE	G	4947
BASELINE (2005)		L&BR IN N CB 6.5M(21.3FT) W/O BCR @ NW COR HUNTINGTON DR & SHAMROCK AVE	G	4948
BASELINE (2005)		L&BR IN N CB 300MM(1FT) W/O BCR @ NW COR HINTINGTON DR & CALIFORNIA AVE	G	4949
BASELINE (2005)		CSBM MON IN E END HDWL RR BRIDGE 9M(29.5FT) W/O BCR 2.7M(8.9FT) S/O CF @ SW COR HUNTINGTON DR & IRWINDALE AVE 34M(110FT) W/O & 14.5M(48FT) S/O C/L INT MKD (BM 11-21D 1977)	G	4951
COVINA (2005)		CE TAG IN N CB 1.5M(5FT) W/O BCR @ NW COR SUNSET AVE & DURNESS ST	G	4952
COVINA (2005)	370.086 112.803	L&PK IN E CB @ BCR @ SE COR SUNSET AVE & VINE AVE	G	4953
COVINA (2005)		DPW BM TAG IN E CB 1M(3.3FT) S/O BCR @ SE COR SUNSET AVE & ROWLAND AVE	G	4954
COVINA (2005)		DPW BM TAG E CB 13M(42.7FT) N/O BCR @ NE COR IRWINDALE AVE & SAN BERNARDINO RD	G	4955
COVINA (2005)		DPW BM TAG IN E CB 1M(3.3FT) S/O BCR @ SE COR IRWINDALE AVE & MARTINEZ ST	G	4957
COVINA (2005)		DPW BM TAG E CB 1M(3.3FT) S/O BCR @ SE COR IRWINDALE AVE & ORNELAS ST	G	4958
COVINA (2005)		L&BR IN W CB 3M(9.8FT) S/O BCR @ SW COR IRWINDALE AVE & GLADSTONE ST	G	4959

QUAD YEAR	ELEV FOOT/METER	DESCRIPTION B	M N	UMBER
COVINA (2005)	516.583 L&BR IN E C 157.455 PARAMOUN	CB 1.5M(5FT) N/O BCR @ SE COR IRWINDALE AVE & IT ST	G	4960
COVINA (2005)	545.566 L&BN IN E C 166.289 GATEWAY E	B 300MM(1FT) S/O BCR @ SE COR IRWINDALE AVE BUS DR	G	4961
COVINA (2005)		EDGE CONC DRWY TO HSE #19933 COVINA HILLS RD N/O C/L 750MM(2.5FT) N/O EDGE PVMT & 3.5M(11.5FT) E/O	G	4962
COVINA (2005)		G IN CONC F HYD PAD 17.5M(57FT) E/O C/L DRWY TO HSE (INA HILLS RD 6M(20FT) S/O C/L	G	4963
COVINA (2005)	864.976 DPW BM TA 263.645 HILLS RD 6N	G 4.5M(15FT) E/O C/L CONC DRWY TO HSE #21138 COVINA M(20FT) S/O C/L ST	G	4964
BASELINE (2005)		DUSTRY DISK IN N CB 8M(26.2FT) W/O BCR @ NW COR /D & CAMINO DE TEODORO (FAIRWAY DR TO S) MKD (GPS -029 1997)	G	5262
BASELINE (2005)		AG IN S CB HUNTINGTON DR 13M(43FT) S/O C/L & /O C/L PROD CALLE MARIPOSA (@ BLDG #1620)	G	5355
BASELINE (2005)	528.083 LACO BM TA 160.960 DR & AMBER	AG IN S CB 1M(3.3FT) W/O BCR @ SW COR HUNTINGTON RWOOD DR	G	5356
BASELINE (2005)		AG IN S CB FOOTHILL BLVD 13M(43FT) S/O C/L & E/O BRIDGE OVER SAN GABRIEL RIVER (@ PP #2127870E)	G	5357
BASELINE (2005)		AG IN S CB @ BLDG #16100 FOOTHILL BLVD 13M(43FT) S/O 0.1MI) E/O IRWINDALE AVE	G	5358
BASELINE (2005)	599.095 LACO BM TA 182.605 & TODD AVE	AG IN S CB 1M(3.3FT) E/O BCR @ SE COR FOOTHILL BLVD	G	5359
BASELINE (2005)	609.237 LS TAG #677 185.696 & AZUSA AV	71 IN N CB 4M(13FT) E/O BCR @ NW COR FOOTHILL BLVD /E	G	5360
BASELINE (2005)	608.710 LACO BM TA 185.535 & AZUSA AV	AG IN N CB 1M(3.3FT) E/O BCR @ NE COR FOOTHILL BLVD /E	G	5361
BASELINE (2005)	602.988 LACO BM TA 183.791 & CERRITOS	AG IN N CB 1M(3.3FT) W/O BCR @ NW COR FOOTHILL BLVD S AVE	G	5362
BASELINE (2005)	622.572 LACO BM TA 189.761 E/O C/L PRO	AG IN S CB FOOTHILL BLVD 13M(43FT) S/O C/L & 5M(16.5FT) DD SEQUOIA LANE	G	5363
COVINA (2005)		AG IN S CB LIVE OAK AVE 9M(29.5FT) W/O C/L DRWY TO 13M(43FT) S/O C/L & 45M(148FT) W/O C/L LONGDEN AVE	G	5364
COVINA (2005)		AG IN N CB LIVE OAK AVE 1M(3.3FT) W/O BCR 13M(43FT) 7M(121FT) W/O C/L LONGDEN AVE	G	5365
COVINA (2005)		AG IN S CB LIVE OAK AVE 14M(46FT) W/O C/L DRWY TO 406 13M(43FT) S/O C/L & 356M(0.2MI) W/O LONGDEN AVE	G	5366
COVINA (2005)		AG 1M(3.3FT) S/O END OF WINGWALL 15M(49.2FT) S/O C/L /Y & 192M(630FT) W/O C/L BUENA VISTA ST	G	5367

QUAD YEAR	ELEV FOOT/METER	DESCRIPTION B	M N	UMBER
COVINA (2005)	128.512 BLDG #1400	AG IN S CB ARROW HWY 21M(69FT) E/O C/L DRWY TO 0 13M(43FT) S/O C/L & 356M(0.2MI) E/O E END BRIDGE OVER 2M N/O E END CONC WALL)	G	5368
COVINA (2005)		BABUT @ SW COR ARROW HWY BRIDGE OVER SANTA ILLWAY 7.5M(24.6FT) S/O C/L & 18.5M(60.7FT) W/O C/L	G	5369
COVINA (2005)	129.629 E/O BCR 16I	P OF ENGR DISK IN CONC PAD FOR VENT PIPE10M(33FT) M(52.5FT) S/O C/L ARROW HWY & 37M(121FT) E/O C/L DE RD (6.5FT S/O CF)	G	5370
COVINA (2005)		AG IN S CB LIVE OAK AVE 13M(43FT) S/O C/L & 5M(16.4FT) ROW HWY (@ BLDG #14312)	G	5371
COVINA (2005)	429.971 BALDWIN PA 131.056 & MAINE AV	ARK/IRWINDALE DISK IN MCR @ SE COR ARROW HWY 'E MKD (1987)	G	5372
COVINA (2005)	460.251 LA TAG #42 140.285 AZUSA CYN	15 IN S CB 300MM(1FT) E/O BCR @ SE COR ARROW HWY & I RD	G	5373
COVINA (2005)	466.521 L&BN IN S C 142.196	CB @ BCR @ SW COR ARROW HWY & FORTH ST	G	5374
COVINA (2005)	473.161 LACO BM TA 144.220 AYON AVE	AG IN S CB 1M(3.3FT) E/O BCR @ SE COR ARROW HWY &	G	5375
COVINA (2005)	476.818 LACO BM TA 145.335 VINCENT AV	AG IN S CB 1M(3.3FT) W/O BCR @ SW COR ARROW HWY & VE	G	5376
COVINA (2005)	501.641 CE TAG IN S 152.901 PROD HOMI	S CB ARROW HWY 13M(43FT) S/O C/L & 3M(9.8FT) E/O C/L EREST AVE	G	5377
COVINA (2005)	548.064 LACO BM TA 167.050 HOLLENBEC	AG IN W CB 1M(3.3FT) S/O BCR @ SW COR ARROW HWY & CK AVE	G	5378
COVINA (2005)	414.826 LACO BM TA 126.439 21M(69FT) E	AG IN N CB BUENA VISTA ST 13.5M(44.3FT) N/O C/L & E/O C/L TIFAL AVE	G	5379
COVINA (2005)	133.402 N P/L BLDG	BR DISK IN E CB BUENA VISTA ST 10.5M(34.4FT) E/O C/L @ #2240 108M(354FT) S/O C/L TUCKAWAY LN MKD E/DUARTE CITY LIMIT LINE)	G	5380
COVINA (2005)		BR DISK IN W CB BUENA VISTA ST 10M(32.8FT) W/O C/L & C) S/O C/L TUCKAWAY LN MKD (IRWINDALE/DUARTE CITY	G	5381
COVINA (2005)		03 IN SW CB RET 2M(6.5FT) E/O BCR 18M(59FT) W/O C/L FA ST & 13M(43FT) S/O C/L DUARTE RD	G	5382
COVINA (2005)		SK IN SW COR C. B. 2M(6.6FT) N/O BCR @ NE COR ARK BLVD & RAMONA BLVD MKD (MF 19D 1939)	G	5384
COVINA (2005)	388.992 LACO BM TA 118.565 BLVD & OHI	AG IN E CB 1M(3.3FT) N/O BCR @ NE COR BALDWIN PARK O ST	G	5385
COVINA (2005)		AG IN E CB 1M(3.3FT) N/O BCR @ NE COR BALDWIN PARK VE ST (NR S END C. B.)	G	5386

QUAD YEAR	DESCRIPTION ELEV FOOT/METER		BM NUMBE	
	. 00 1/11/12			
COVINA (2005)		ACO BM TAG IN S CB 1M(3.3FT) W/O BCR @ SW COR BALDWIN PARK LVD & LIVE OAK AVE	G	5387
COVINA (2005)		ACO BM TAG IN N CB LIVE OAK AVE 13M(43FT) N/O C/L & 27M(89FT) //O C/L ARROW HWY	G	5388
BASELINE (2005)		ACO BM TAG IN S CB 1M(3.3FT) E/O BCR @ SE COR GILMAN RD & AMONA BLVD	G	5389
COVINA (2005)		M PK IN E CB 300MM(1FT) S/O BCR @ SE COR IRWINDALE AVE & UEENSIDE DR	G	5390
COVINA (2005)		WD BM DISK IN N END C. B. 13.5M(44.3FT) N/O BCR @ NE COR ADILLO ST & VINCENT AVE MKD (MF 17A 1989)	G	5391
COVINA (2005)		ACO BM TAG IN N CB @ E END C. B. 12M(39.4FT) W/O BCR @ NW OR BADILLO ST & AZUSA AVE	G	5392
COVINA (2005)		ACO BM TAG IN SW END C. B. 5M(16.4FT) E/O BCR @ SE COR ADILLO ST & AZUSA AVE 13.5M(44.3FT) S/O & 25.5M(83.7FT) E/O C/L IT	G	5393
COVINA (2005)		&T IN S CB 6.5M(21.3FT) E/O BCR @ SE COR BADILLO ST & OLLENBECK AVE	G	5394
COVINA (2005)		&T IN E CB AZUSA AVE 13.5M(44FT) E/O C/L ON C/L PROD RANCISQUITO AVE	G	5395
COVINA (2005)		SGS BM MON IN E CB CITRUS ST 9M(29.5FT) E/O C/L & 35.5M(116FT) /O C/L PROD VINE AVE MKD (51 DOR 1976)	G	5396
COVINA (2005)	529.124 L& 161.277 AV	&T IN S CB 1M(3.3FT) W/O BCR @ SW COR CITRUS ST & CAMERON VE	G	5397
COVINA (2005)		&T IN E CB 500MM(1.6FT) N/O BCR @ SE COR CITRUS ST & AMERON AVE	G	5398
COVINA (2005)		&T IN S CB CAMERON AVE 11.5M(38FT) S/O C/L & 3M(9.8FT) W/O C/L ROD BARRANCA ST	G	5399
COVINA (2005)		ACO BM TAG IN S CB CAMERON AVE 10.5M(34FT) S/O C/L & 2M(6.6FT) /O C/L PROD VIA CABALLOS	G	5401
BASELINE (2005)		ACO BM TAG IN E CB GRAND AVE @ S END C. B. 14M(46FT) E/O C/L & DOM(0.2MI) N/O LA PUENTE RD	G	5402
BASELINE (2005)		ACO BM TAG IN E CB GRAND AVE @ SIGNAL WARNING LT 14M(46FT) /O C/L & 350M(0.2MI) N/O STONEYBROOK DR	G	5403
BASELINE (2005)		&T IN E CB 1.5M(5FT) S/O BCR @ SE COR GRAND AVE & CAMERON VE N (FROM THE E)	G	5404
BASELINE (2005)		&T IN E CB GRAND AVE 13M(42.7FT) E/O C/L & 7.5M(24.6FT) N/O C/L ROD ACRIDGE DR	G	5405
COVINA (2005)		DBM TAG IN W NOSE OF ISLE ON C/L TEMPLE AVE & 147M(482FT) O ROCK&CONC CITY OF WALNUT SIGN 1.7K(1.1MI) E/O GRAND AVE		5406

QUAD YEAR	ELE FOOT	DESCRIPTION E METER	M N	UMBER
BASELINE (2005)	544.693 166.023	L&DPW TAG MC CB @ NW COR CITRUS AV & BADILLO ST	G	5447
BASELINE (2005)		L&DPW BM TAG IN CB 300MM(1FT) E/O BCR @ NW COR CITRUS AV & CYPRESS ST	G	5448
BASELINE (2005)		L&LACO BM TAG @ NW COR GRAND AV & VALLEY BL 18.3M(60FT) N/O & 38.1M(125FT) W/O C/L INT 0.3M(1FT) W/O BCR	G	5449
BASELINE (2005)		L&LACO BM TAG @ NW COR GRAND AV & VALLEY BL 41.2M(135FT) N/O & 18.3M(60FT) W/O C/L INT @ N END C.B.	G	5450
BASELINE (2005)		L&LACO BM TAG 300MM(1FT) E/O BCR @ NE COR POMONA BL & TEMPLE AV 9.6M(32FT) N/O & 22.9M(75FT) E/O C/L INT	G	5451
BASELINE (2005)		L&DPW BM TAG E CB VALLEY BL 12.2M(40FT) E/O C/L & 300MM(1FT)S/O SLY TOP X DRIVE TO BLDG #4200	G	5452
BASELINE (2005)		L&T IN W CB 600MM(2FT) N/O BCR @ NW COR MYRTLE AV & DUARTE RD 19M(62.3FT) N/O & 13M(42.7FT) W/O C/L INT	G	5456
BASELINE (2005)		L&T IN E CB @ BCR @ NE COR MYRTLE AV & LONGDEN AV 17M(55.8FT) E/O & 11M(36.1FT) N/O C/L INT	G	5457
BASELINE (2005)		L&LS#6711 TAG IN S CB 1M(3.3FT) W/O BCR @ SW COR GARVEY AV & VALLEY BL 12M(42FT) S/O & 20M(65.6FT) W/O C/L INT	G	5458
BASELINE (2005)		L&LACO DPW TAG 600MM(2FT) S/O BCR @ SW COR BALDWIN PARK BL & TRACY ST 18.3M(60FT) S/O & 18.3M(60FT) W/O C/L INT	G	5460
BASELINE (2005)		L&LACO DPW BM TAG IN W CB 300MM(1FT) N/O BCR @ NW COR SYRACUSE AV & FINCHLEY ST 13.7M(45FT) N/O & 7.6M(25FT) W/O C/L INT	G	5461
BASELINE (2005)		L&T E CB SERVICE RD 6.7M(22FT) N/O BCR @ NE COR FRANCISQUITO AV & HACIENDA BL 22.9M(75FT) N/O & 12.2M(40FT) E/O C/L INT	G	5462
BASELINE (2005)		CO ENG BM MON 18.3M(60FT) E/O BCR @ E END C.B. @ SE COR FRANCISQUITO AV & WALNUT AV 30.5M(100FT) E/O & 12.2M(40FT) S/O C/L INT MKD (BM 37-7A 1971 CO ENG RE7078)	_	5463
BASELINE (2005)	382.306 116.527	L&T IN E CB 600MM(2FT) S/O BCR @ NE COR AZUSA WAY & VALLEY BL	G	5464
BASELINE (2005)		L&LS#2977 TAG @ B/W @ BCR @ NW COR HAMBLEDON AV & VALLEY BL 13.7M(45FT) N/O & 12.5M(41FT) W/O C/L INT	G	5465
BASELINE (2005)		L&T @ B/W @ BCR @ NW COR HAMBLEDON AV & VALLEY BL 19.8M(65FT) N/O & 10.4M(34FT) W/O C/L INT	G	5466
BASELINE (2005)		L&T IN W CB 300MM(1FT) N/O BCR @ SW COR AZUSA AV & WING LN 12.2M(40FT) S/O & 12.2M(40FT) W/O C/L INT	G	5467
BASELINE (2005)		CITY OF INDUSTRY BR MON @ B/W @ BCR @ SW COR VALLEY BL & FULLERTON RD 15.2M(50FT) S/O & 18.9M(62FT) W/O C/L INT MKD (CITY OF INDUSTRY 1-025 1997 GPS CONTROL)	G	5468
BASELINE (2005)		L & BM TAG IN N CB 300MM(1FT) W/O BCR @ NW COR VALLEY BL & NOGALES ST 15.2M(50FT) N/O & 16.8M(55FT) W/O C/L INT	G	5469

QUAD YEAR	ELEV FOOT/METER	DESCRIPTION E	BM N	UMBER
BASELINE (2005)		S IN N CB 300MM(1FT) E/O BCR @ NE COR VALLEY BL & ST 15.2M(50FT) N/O & 16.8M(55FT) E/O C/L INT	G	5470
BASELINE (2005)		N CB 2.1M(7FT) E/O BCR @ NW COR VALLEY BL & PIERRE (45FT) N/O & 19.8M(65FT) W/O C/L INT	G	5471
BASELINE (2005)		B IN N CB 300MM(1FT) E/O BCR @ NE COR VALLEY BL & D 13.7M(45FT)N/O & 19.8M(65FT) E/O C/L INT	G	5472
COVINA (2005)		M TAG @ N END C.B. @ E END PROP. LINE HSE#20822 T) S/O C/L COVINA HILLS RD	G	5489
COVINA (2005)		M TAG IN CB RUNNING ALONG EAST EDGE DR HSE#1465) N/O C/L COVINA HILLS RD	G	5490
COVINA (2005)		BM TAG 300MM(1FT) E/O BCR @ SE COR COVINA HILLS RD DEL FUERTE DR 7.6M(25FT) S/O & 16.5M(54FT) E/O C/L INT	G	5491
COVINA (2005)	406.255 L&T @ NE 123.827 E/O BCR	COR BUENA VISTA ST & AVENIDA BARBOSA 300MM(1FT)	G	5492
COVINA (2005)	445.849 L&T @ BC 135.895	R @ NW COR BUENA VISTA ST & KELLWIL WAY	G	5493
COVINA (2005)	148.239 RE 5869) (RVEY CONTROL SYSTEM MON MKD (AZUSA K-12 RM1 1957 ② SW CORNER ARROW HWY & LARK ELLEN AV 12.2M(40FT) M(40FT) W/O C/L INT	G	5494
COVINA (2005)		AG IN S CB 12.2M(40FT) S/O C/L ARROW HWY & 3M(10FT) ROD CLYDE BANK AV	G	5495
COVINA (2005)	350.874 L&T @ NV 106.947 BCR	COR MERCED AV & BALDWIN PARK BL 600MM(2FT) S/O	G	5497
COVINA (2005)	350.624 L&LADPW 106.871 W/O BCR	TAG @ SE COR MERCED AV BALDWIN PARK BL 600MM(2FT)	G	5498
COVINA (2005)		BM TAG @ NE COR ARROW HWY & AVENDIA BARBOSA ISTA) 300MM(1FT) E/O BCR	G	5499
COVINA (2005)		BM TAG @ NW COR ARROW HWY & AVENDIA BARBOSA ISTA) 300MM(1FT) W/O BCR	G	5500
COVINA (2005)	439.257 L&T @ SW 133.886	/ COR ARROW HWY & BLEEKER ST 300MM(1FT) E/O BCR	G	5501
COVINA (2005)	443.646 L&LADPW 135.224 W/O BCR	BM TAG @ SW COR ARROW HWY & HEINTZ ST 300MM(1FT)	G	5502
COVINA (2005)	447.529 L&LADPW 136.407 W/O BCR	BM TAG @ SW COR ARROW HWY & ELTON ST 300MM(1FT)	G	5503
COVINA (2005)		NP MKD 'BALDWIN PARK/IRWINDALE 1987' @ SW COR WY & AZUSA CYN RD @ CTR CURB RETURN	G	5504
COVINA (2005)	466.939 L&LADPW 142.323 BCR	BM TAG @ SE COR ARROW HWY & 4TH ST 300MM(1FT) E/O	G	5505

QUAD YEAR	ELEV FOOT/METER	DESCRIPTION B	M N	UMBER
COVINA (2005)	495.825 L&BM T 151.128 FRANCI	AG N CB 300MM(1FT) W/O BCR @ NW COR AZUSA AV & SQUIT0 AV	G	5521
COVINA (2005)	433.566 L&NAIL 132.151 ELLEN	E CB 1.8M(6FT) N/O BCR @ NE COR FRANCISQUITO AV & LARK AV	G	5522
BASELINE (2005)	408.491 L&NAIL 124.508 FRANCI	N CB 3M(10FT) W/O C/L PROD PASS & COVINA RD & SQUITO AV	G	5523